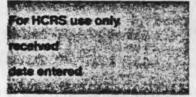
FHR-8-300 (11-78)

United States Department of the Interior Heritage Conservation and Recreation Service

National Register of Historic Places Inventory—Nomination Form



See instructions in How to Complete National Register Forms Type all entries—complete applicable sections

1. Name

5

historic 77 Raven Rock Section -- Delaware and Raritan Canal Historic District

.

and/or common Bartonville Section

2. Location

street & number	State Route 2	9		not for publication
city, town	Delaware Townshi	p S England Tup	congressional district	
state New	Jersey c	ode county	Hunterdon	: code
3. Clas	sification			
Category <u>×</u> district building(s) structure site object	Ownership public private both Public Acquisition in process being considered	Status X occupied unoccupied work in progress Accessible X yes: restricted yes: unrestricted no	Present Use agriculture commercial educational entertainment government industrial military	museum park private residence religious scientific transportation other:
4. Owr	ner of Prop			
street & number city, town R.	aven Rock	vicinity of	state	New Jersey
5. Loca	ation of Le	gal Descripti	on	
courthouse, regi	istry of deeds, etc.	Hunderdan 6 Co	ust mae	
street & number				
city, town	namosta .	i i	state	NT
		n in Existing	Surveys	
itle NJHS	S: Suntanuille Toukun I D & R Canal N		operty been determined ek	egible? <u>ves</u> n
date 1979	-1981		federalX stat	te county loca
depository for s	urvey records NJ Off	ice of Cultural and E	nvironmental Service	es
city, town	109 West State St.	, Trenton	state	NJ 08625

7. Description

Condition

fair

excellent 1 good

deteriorated

ruins _ unexposed **Check one** h original site moved date .

Describe the present and original (if known) physical appearance

Check one

1 unaltered

_ altered

DESCRIPTION:

The Raven Rock section of the Delaware and Raritan Canal historic district is a strip of land lying contiguous to and east of the Delaware and Raritan Canal. The twelve structures in the district are located along State Route 29, which parallels the canal, and are nestled beneath a steep, heavily wooded hill. All of the structures are residential and are grouped together forming a small village which was constructed at the turn of the 18th century. The buildings are all vernacular in style, primarily due to the rural nature of the area. Removed from the pressures of urban sprawl because of its remote rural location, Raven Rock has been able to retain its late 18th century and early 19th century ambiance, and slower paced lifestyle.

Almost all of the structures are small; they range between 1000 and 1500 square feet. Because of the steeply rising hill to the east many of the houses have either half or fully exposed stone basements facing the road and the canal. Their upper levels are wood frame with clapboard. Most of the structures clearly exhibit evidence of several building periods.

The most significant historical structure is the Saxtonville Tavern (00.00.01), first begun in 1782 and enlarged twice between 1801 and 1835. This building served as a house, tavern, hotel, and social center for the surrounding area. It is also typical of the early stone houses located throughout the Delaware River Valley.

0.0.

Just south of the tavern is a house (00.00.02) with an exposed stone basement and clapboard upper levels, which has a magnificent Italianate porch -complete with champhered posts, arched knee braces, finials, and bracketed cornice.

Virtually all the buildings were and are presently single family residences. There have only been two 20th century additions to the district and these are in scale with the historic structures.

The historic district is distinguished from its surroundings by the density of its development in relationship to the primarily rural wooded or farmed environment.

N

SIGNIFICANCE:

The Raven Rock section of the Delaware and Raritan Canal historic district is significant as a grouping of early 19th century stone and wood frame structures which have survived into the 20th century relatively unaltered. It's receptor access From the new local for 0's R. Canal & the bis canp for my motivities there The town was also a stop on the canal and the Belvedere-Delaware Railroad was a may portain the grown of this section. They construction of the Pabo influenced is dwelpts, as a and as a result was a focal point for the surrounding countryside. MA Lepot was located

For Superville Juccer - 19305 - 4000

in last a Parta

(101 891)

NOT

HISTORY:

tala on The history of Raven Rock is skimpy due to the lack of recorded documents in rural localities. The name of the village was originally Saxtonville after Nathaniel Saxton, the principal landholder in the area. Road returns as early as 1811 refer to the area as Saxton's Mills although there is no ty such wherey (00.00.01) evidence of where the mills might have been. The Saxtonville Tavern A which was originally a farmhouse, is probably the oldest structure in the village. alts it was purchased by Nathanine 1 Senten Converted to a public house in the early 19th century, it provided room and board to weary travellers on the old Frenchtown-Lambertville Road.

In 1831-34 the Delaware and Raritan Canal was constructed between Bordentown on the Delaware River and New Brunswick on the Raritan River. A feeder canal, used to supply water to the main canal, was built northward from Trenton up the Delaware River. The inlet of the feeder was at Bull's Island, directly across Route 29 from Raven Rock. An inlet lock was constructed at this point to regulate water supply into the canal and a base camp for the migrant workers was established on Bull's Island. This camp was the source of at least two worker riots and one cholera epidemic during the early 1830's, and were duly recorded in the minute books of the Delaware and Raritan Canal Company.

In 1852 the Belvedere-Delaware Railroad was completed as far as Saxtonville and a station was built. This, coupled with the completion of the bridge across the Delaware River connecting the village with Lumberville, probably spurred some commercial development. The 1873 map of Hunterdon County labels the village as Raven Rock, but the origin or reason for the new name is not recorded. The 1873 map also shows some of the increased activity taking place: there were several stores, a post office, the railroad station, and an office of the canal company, all located in Raven Rock.

It is doubtful that any further development occurred after 1873 since both the canal and railroad were losing money by the late 1800's. The canal's abandonment in the 1930's and the eventual demise of the railroad sounded an economic death bell. The commercial establishments were abandoned and eventually torn down, leaving only the old Saxtonville Tavern and small residences remaining.

3 18.73 mgs.

9. Major Bibliographical References

Acreage of nominated prope	erty		
Quadrangle name <u>Lumbe</u> UMT References		3	Quadrangle scale <u>1:24000</u>
Zone Easting	Northing	* Zone	Easting Northing
		- D	
Verbal boundary descrip	tion and justification		
See attached sh			
List all states and counti	ies for properties over	lapping state or c	ounty boundaries
state	code	county	code
state	code	county	code
	son and Steven Baue nd Raritan Canal Co		ate 1 Nov 80
organization Delaware a	nd Raritan Canal Co	ommission d	ate 1 Nov 80 Mephone 609-292-2101
rganization Delaware an street & number 25 Calho	nd Raritan Canal Co	ommission da ta	
erganization Delaware an street & number 25 Calho sity or town Trenton	nd Raritan Canal Co un St.	ommission da ta	Nephone 609-292-2101
Arrest & number 25 Calho Arrest & number 25 Ca	nd Raritan Canal Co un St. Storic Pres	ervation d	Nephone 609-292-2101
erganization Delaware an street & number 25 Calho sity or town Trenton	nd Raritan Canal Co un St. Storic Pres	ervation d	609-292-2101
Argenization Delaware an Arrest & number 25 Calho Arrest & number 25 Calho Arrenton Trenton 12. State His The evaluated significance of <u>national</u> As the designated State Histo (65), I hereby nominate this procording to the criteria and pro- terms of the criteria and pro-	nd Raritan Canal Co un St. Storic Prese t this property within the <u>X</u> state procedures set forth by the procedures set forth by the	ervation d state is: local for the National Histor he National Register	Nephone 609-292-2101 NJ Officer Certification
Arrest & number 25 Calho Arrest & number 25 Calho Arrest & number 25 Calho Arrest & number 25 Calho Trenton 12. State Historic national As the designated significance of national As the designated State Historic 65), I hereby nominate this procording to the criteria and State Historic Preservation O	nd Raritan Canal Co un St. Storic Prese t this property within the <u>X</u> state procedures set forth by the procedures set forth by the	ervation d state is: local for the National Histor he National Register	Alephone 609-292-2101 Tate NJ Officer Certification Dric Preservation Act of 1966 (Public Law 89- and certify that it has been evaluated ation and Recreation Service.
Arrent & number 25 Calho Arrent & number 25 Calho Arrent & number 25 Calho Arrenton Trenton 12. State Historic Arrentonal As the designated State Historic Arrentonal As the designated State Historic Arrentonal A	nd Raritan Canal Co un St. Storic Press f this property within the <u>X</u> state property for inclusion in the procedures set forth by the officer signature	ervation d ervation d state is: local for the National Histo he National Register he Heritage Conserva	Alephone 609-292-2101 Tate NJ Officer Certification oric Preservation Act of 1966 (Public Law 89- and certify that it has been evaluated ation and Recreation Service. date
Arrent & number 25 Calho Arrent & number 25 Calho Arrent & number 25 Calho Arrenton Trenton 12. State Historic Arrentonal As the designated State Historic Arrentonal As the designated State Historic Arrentonal A	nd Raritan Canal Co un St. Storic Prese this property within the state oric Preservation Officer to procedures set forth by the officer signature s property is included in the s property is included in the	ervation d ervation d state is: local for the National Histo he National Register he Heritage Conserva	Alephone 609-292-2101 Tate NJ Officer Certification oric Preservation Act of 1966 (Public Law 89- and certify that it has been evaluated ation and Recreation Service. date

VERBAL BOUNDARY DESCRIPTION AND JUSTIFICATION

The Raven Rock portion of the Delaware and Raritan Canal historic district begins at the northern property line of block 46 lot 15 and proceeds southward along the base of a large cliff. The district veers eastward and climbs the hill partially to include the structure on block 46 lot 4. From the eastern border of this property the district boundary follows Quarry Road westward until it intersects with New Jersey State Route 29 and the eastern boundary of the Delaware and Raritan Canal district.

The eastern boundary of this segment was constructed to include the structures within Raven Rock, utilizing natural (cliff) and major man made boundaries (roads).

NEW JERSEY OFFICE OF HISTORIC PRESERVATION HISTORIC SITES INVENTORY # INDIVIDUAL STRUCTURE SURVEY FORM _____ HISTORIC NAME: SAXTONVILLE TAVERN COMMON NAME: SAXTONVILLE TAVERN LOCATION : ROUTE 29 MILE D. D. 1 BLOCK D046 LOT 00014 NICIPALITY/COUNTY: RAVEN ROCK, DELAWARE TWP., HUNTERDON CO. SGS QUAD: LUMBERVILLE UTM REFERENCES: OWNER/ADDRESS: MCALOAN, HENRY ZONE/NORTHING/EASTING ROUTE 29. RAVEN ROCK DESCRIPTION STRUCTURES PRESENT: SINGLE FAMILY HOUSE CONSTRUCTION DATE: C. 1782 SOURCE OF DATE: DEED DATE ARCHITECT: UNKNOWN BUILDER: UNKNOWN STYLE: 18 CENT. VERNACULAR FORM/PLAN TYPE: 8 BAY X 2 BAY ASYMMETRICAL MASS RECTANGULAR PLAN BETWEEN 1000 & 2000 NUMBER OF STORIES: 2.0 FOUNDATION: STONE EXT. WALL FABRIC: STONE ASHLAR BOND STUCCO FENESTRATION: 9 OVER 6 6 OVER 6 DOUBLE HUNG WINDOW RECTANGULAR OPENING PLAIN SURROUND ROOF TYPE:

IN CENTER

CHIMNEYS: PLAIN

PHOTO NEGATIVE FILE # 9/241-1

MAP <INDICATE NORTH>



ADDITIONAL ARCHITECTURAL DESCRIPTION:

ORIGINAL STRUCTURE HAD A TWO STORY PORCH ACROSS THE FRONT. THIS WAS REMOVED IN THE 1950'S. ORIGINAL HOUSE WAS THE 3 BAY CENTER HALL PORTION TO THE LEFT. TWO SUCCEEDING ADDITIONS BOTH BEFORE 1850 WERE BUILT ON THE RIGHT.

LARGE LOT LANDSCAPING

60-100" FRM LOT LINE

SURROUNDING ENVIRONMENT: SCATTERED BLDGS. WOODLAND ACROSS RCAD TO CANAL NOT SEEN FROM CANAL

SIGNIFIC ANCE:

ARCHITECTURAL SIGNIFICANCE: SIGNIFICANT

EXCELLENT EXAMPLE OF A VERNACULAR STONE STRUCTURE FROM THE 18TH CENTURY, THE ORIGINAL 3 BAY PORTION OF THIS BUILDING IS SIMILAR IN CONSTRUCTION AND MASS TO OTHER FARM HOUSES IN THE DELAWARE RIVER VALLEY. SUBSEQUENT ADDITIONS SHOW CHANGING FAMILY NEEDS AND USE FOR THE STRUCTURE. ADDS GREATLY TO THE 19TH CENTURY AMBIANCE OF THE AREA.

HISTORICAL SIGNIFICANCE: OUTSTANDING

ORIGINALLY BUILT IN 1782 BY MOSES QUIMBEY AS A FARMHOUSE, THE STRUCTURE WAS ENLARGED BETWEEN 1801 AND 1810. IN 1810 NATHANIEL SAXTON, A FLEMINGTON LAWYER, PURCHASED THE STONE HOUSE AND ENLARGED IT AGAIN SOME TIME BEFORE 1835. SAXTON USED THE BUILDING AS A TAVERN, OFFERING ROOM AND BOARD TO WEARY TRAVELERS ALONG THE LAMBERTVILLE-FRENCHTOWN ROAD (ROUTE 29). THE TAVERN OPERATED UNTIL 1874 WHEN THE PROPERTY WAS SOLD TO ANCESTORS OF THE PRESENT OWNERS. AT ONE TIME THE POST OFFICE WAS LOCATED IN THIS BUILDING.

ORIGINAL USE: RES. LIGHT ZONING: RES LIGHT. PRESENT USE: RES. LIGHT

REGISTER ELIGIBILITY: PART OF DISTRICT

THREATS TO SITE:

COMMENTS :

NR Nomination from 19305 of 1985

REFERENCES: CORNELL MAP OF HUNTERDON CO. - 1851 LAKE & BEERS MAP OF PHILADELPHIA & TRENTON - 1860 EVERTS & STEWART ATLAS OF HUNTERDON CO. - 1873 PUGH & DOWNING MAP OF HUNTERDON CO. - 1902 HPBS NP

RECORDED BY: STEVEN BAUER & DAVID GIESON DATE: 1979 - 1980 ORGANIZATION: DELAWAPE & RARITAN CANAL COMMISSION

HISTORY OF SAXTONVILLE TAVERN

Research and facts by B. A. Serby, Chairman of Del. Dwp. Tercentenary Committee.

0,0.1 CampRook

DERCORAL

This building was one of two of Hunterdon County's structures selected by The American Historic Building Survey in 1939 as worthy of being recorded in detail for the benefit of posterity. The other building so honored was Fleming's Castle at Flemington.

The architects and historians of the Federal Historic American Building Survey in 1939 completely documented the Saxtenville Tavern with 8 photographs and 14 shoets of blue prints. Scaled drawings record every detail; fleer plans interior and exterior elevations, fireplace mantels and pannelling, chair rails and mouldings as well as hardware. These blue prints, 17 inches by 23 inches in size are available at 15 cents each from the Library of Congress. They are of great value to designers or restorers of early Hunterdon County Hences.

The original unit of the old building dating from 1782 contains a kitchen fireplace 10 feet 6 inches wide, complete with iron orane for cooking pets and a 20 inch wide pine board covering the roughly hown eak lintel beam. Outside the kitchen door is a smaller fireplace, 4 feet wide, for summer cooking.

The dinning reem fireplace with a reeded design and a framed over-mantel is similar to these in the Laszle and Serby houses mearby. It is objeusly the work of a skilled craftsman, probably an itimerant wood worker or skilled beat carpenter putting his skill to wintertime use.

The original unit of 1782 was extended between 1801 and 1835 to form a public house and tavorn which flourished from about 1810 to 1866, reaching its apogee shortly before it was deprived of 71/100 acres of canal frontage by condemnation in 1852 for the building of the Belvidere Delaware Railroad. Completion of the Lumberville Bridge acress the Delaware to Bull's Island rebably favored business at this point.

The Saxtenville Tavern teek its name from the village which was named after the principal land owner in Saxtenville, Nathaniel Saxten.

A map of 1811 gives Raven Rock as "Saxtenville", and read returns of that year refer to "Saxten's Mills" as a place mame for Raven Rock.

Saxten, by deed on March 28, 1810 bought the 15 acre tavern let which originally was part of a 625 acre Provincial land grant out of Indian lands given on November 11, 1712 to Richard Ball and John Ladd.

The last innkeeper was Austin Bray in 1871. The tavern was seld to Austin Bray.

The McAlean family of Raven Rock began their present 85 year tenure of the Tavern property on March 28, 1874 when Themas McAlean of Kingwood Township bought the property for \$'750 at a sale of the property of Ruth S. Bray ordered by the Orphan's Court.

Themas McAlean deeded the preperty to Rachel McAlean on April 6, 1905. Her Sen, W. Wallace McAlean became the new ewner by deed on September 22, 1920. He was a well known teacher in Hunterdon County schools. One of his pupils is our present Senator, Wesley L. Lance.

Five generations of McAleans have lived in these premises. The present ewner, Henry McAlean, a rubber company representative, sen of W. Wallace McAlean renevated the place shortly after World War II and new occupies it as a home with his wife Charlotte and their two sons: Henry, Jr. and Rebert.

Today as for 177 years past this vemerable old stone building shelters Valley men. It has withsteed the hand of time despite land grabs for contemperary "medern improvements" in 1852 and 1959. It stands today a sturdy menument our forebearers, a scenic attraction of the new Delaware River Drive.

This building in years to come will continue to provide inspiration to artists, writers, historians and passing motorists who value its cultural heritage some of whom may reflect on the saying, "A country with no regard for the past will have little future worth remembering.

NEW JERSEY OFFICE OF HISTORIC PRESER INDIVIDUAL STRUCTURE SURVEY FORM	VATION HISTORIC SITES INVENTORY #
INDIVIDUAL STRUCTURE SURVET FURM	
HISTORIC NAME:	COMMON NAME: G ROBERTS HOUSE
LOCATION : ROUTE 29	MILE 0. 0. 2 BLOCK 0046 LOT 00013
UNICIPALITY/COUNTY: RAVEN ROCK, DE	LAWARE THP HUNTERDON CO.
SUS GUAD: LUMBERVILLE	
OWNER/ADDRESS: ROBERTS, GEOFFREY	ZONE/NORTHING/EASTING
RR2 BOX 410. STOCKTON	
ARE DOA 4101 DIVERTOR	
DESCRIPTION	
STRUCTURES PRESENT: SINGLE FAMILY HOU	S.F.
	SOURCE OF DATE: MAPS
	BUILDER: UNKNOWN
STYLE: 19 CENT. VERNACULAR	FORM/PLAN TYPE: 3 BAY X 2 BAY
W/INFLUENCES OF	W/ FLUSH 2 BAY WING
ITALIANATE	ASYMMETRICAL MASS
LIVELANAIE	RECTANGULAR PLAN
	CENTER HALL
	BETWEEN 1000 & 2000

NUMBER OF STORIES: 3.0 FOUNDATION: STONE EXT. WALL FABRIC: CLAPBOARD FENESTRATION: 6 OVER 6 PLAIN SURROUND ROOF TYPE: GABLE CHIMNEYS : PLAIN

STONE ASHLAR BOND DOUBLE HUNG WINDOW RECTANGULAR OPENING - BAY WINDOW W/ FLUSH OVERHANG

PHOTO NEGATIVE FILE # 9/241-2

MAP *SINDICATE NORTH>*



ADDITIONAL ARCHITECTURAL DESCRIPTION:

PORCH HAS CHAMPHERED POSTS WITH MOLDED CAPS. ARCHED KNEE BRACES FORM A SEMI-CIRCULAR OPENING AND HAVE FINIALS WHERE THE BRACES JOIN THE FRIEZE. THE ARCHI-TRAVE HAS A CUT OUT QUARTE FOIL MOTIF. THE CORNICE HAS SHALLOW BRACKETS. THE ENTRANCE HAS A DUTCH DOOR AND IS LOCATED ON THE LOWER STONE LEVEL. THE UPPER TWO FLOORS ARE WOOD CLAPBOARD. THIS IS ONE OF FOUR SUCH HOUSES IN RAVEN ROCK TO UTILIZE THIS STRUCTURE. CLAPBOARD ADDITION TO LEFT WITH MODERN BAY WINDOW. DOOR HAS PILASTERS, ON PEDISTALS, WITH MOLDED CAPS BUT WITH NO ENTABLATURE ACROSS TOP OF ENTRANCE.

SMALL LOT

SURROUNDING ENVIRONMENT: SCATTERED BUILDINGS WOODLAND ACROSS ROAD TO CANAL NOT SEEN FRON CANAL

J. (origan 1885

SIGNIFIC ANCE:

ARCHITECTURAL SIGNIFICANCE: SIGNIFICANT

EXAMPLE OF AN EARLY VERNACULAR 3 BAY CENTER HALL HOUSE WITH AN EXCELLENT ITALIANATE STYLE PORCH WHICH IS OF PATTERN BOOK QUALITY. 19TH CENTURY INTEGRITY UNCOMPROMISED BY LATER ALTERATIONS. ADDS GREATLY TO THE 19TH CENTURY AMBIANCE OF THE AREA.

ORIGINAL USE: RES. HEAVY ZONING: RES. LIGHT PRESENT USE: RES. LIGHT

REGISTER ELIGIBILITY: PART OF DISTRICT

THREATS TO SITE:

COMMENTS :

REFERENCES:

RECORDED BY: STEVEN BAUER & DAVID GIBSON DATE: 1979 - 1980 ORGANIZATION: DELAWARE & RARITAN CANAL COMMISSION

HISTORIC NAME:	COMMON NAME:	
LOCATION : ROUTE 29	MILE 0. 0. 3 BLOCK 0046 LOT CO011	
INICIPALITY/COUNTY: RAVEN ROCK, I	DELAWARE TWP., HUNTERDON CO.	
JSGS QUAD: LUMBERVILLE	UTM REFERENCES:	
OWNER/AD DRESS: ROBERTS, GEOFFREY	ZONE/NORTHING/EAST	INC
ROUTE 2 STOCKTON	*	
DESCRIPTION		
STRUCTURES PRESENT:SINGLE FAMILY H	AUSE	
CONSTRUCTION DATE: C. 1800	SOURCE OF DATE: VISUAL	
ARCHITECT: UNKNOWN	BUILDER: UNKNOWN	
STYLE: 19 CENT. VERNACULAR	FORM/PLAN TYPE: 3 BAY X 1 BAY	
W/INFLUENCES OF	W/ FLUSH 1 BAY W	INC
FEDERAL	W/ FLUSH 2 BAY W	
	ASYMMETRICAL MAS	S
	IRREGULAR PLAN	
	CENTER HALL	
	BETWEEN 1000 & 2	000
NUMBER OF STORIES: 2.5		
FOUNDATION: STONE		
EXT. WALL FABRIC: CLAPBOARD		

FENESTRATION:		DOUBLE HUNG WINDOW	RECTANGULAR OPENING
ROOF TYPE:	GABLE	ARCHED DORMER	W/ WOOD SHINGLES
CHIMNEYS :	PLAIN	BOTH SIDES INTERIOR	

PHOTO

NEGATIVE FILE # 9/241-3

MAP <INDICATE NORTH>



ADDITIONAL ARCHITECTURAL DESCRIPTION:

HOUSE APPEARS TO HAVE BEEN CONSTRUCTED IN FOUR SECTIONS. IT IS IMPOSSIBLE TO DATE THE VARIOUS SECTIONS ALTHOUGH THE PORTION ON THE FAR RIGHT HAS DORMERS WHICH ARE FEDERAL IN THEIR STYLING. THE OTHER SECTIONS TO THE LEFT PROBABLY DATE FROM LATER PERIODS. THIS IS ONE OF FOUR SUCH HOUSES UTILIZING A STONE FIRST FLOOR WITH WOOD FRAME UPPER LEVELS.

LARGE LOT FENCING RETAINING WALLS 60-100° FRM LOT LINE

SURROUNDING ENVIRONMENT: SCATTERED BLDGS. WOODLAND ACROSS RCAD TO CANAL NOT SEEN FROM CANAL

FICA .:

ARCHITECTURAL SIGNIFICANCE: NOTABLE

EXAMPLE OF AN EARLY VERNACULAR I HOUSE WHICH HAS UNDERGONE SEVERAL ADDITIONS WHICH SHOW CHANGING FAMILY NEEDS. 19TH CENTURY INTEGRITY HAS REMAINED INTACT AND THE STRUCTURE ADDS TO THE AMBIANCE OF THE AREA.

ORIGINAL USE: RES. LIGHT ZONING: PRESENT USE: RES. LIGHT

REGISTER ELIGIBILITY: PART OF DISTRICT

THREATS TO SITE:

COMMENTS :

RFFERENCES: CORNELL MAP OF HUNTERDON CO. - 1851 LAKE & BEERS MAP OF PHILADELPHIA & TRENTON - 1860 EVERTS & STEWART ATLAS OF HUNTERDON CO. - 1873 PUGH & DOWNING MAP OF HUNTERDON CO. - 1902

RECORDED BY: STEVEN BAUER & DAVID GIBSON DATE: 1979 - 1980 ORGANIZATION: DELAWARE & RARITAN CANAL COMMISSION

		-
NEW JERSEY OFFICE OF HISTORIC PRESERV INDIVIDUAL STRUCTURE SURVEY FORM	ATION HISTORIC SITES INVENTORY #	
HISTORIC NAME:	COMMON NAME: H UPDEGROVE HOUSE	
LOCATION : ROUTE 29	MILE 0. 0. 4 BLOCK 0046 LOT 00010)
UNICIPALITY/COUNTY: RAVEN ROCK, DEL		
SGS QUAD: LUMBERVILLE	UTM REFERENCES:	
OWNER/ADDRESS: UPDEGROVE, HANNAH RDZ, STOCKTON	ZONE/NORTHING/EAST	ING
DESCRIPTION		
STRUCTURES PRESENT: DUPLEX HOUSE		
	SOURCE OF DATE: VISUAL	
ARCHITECT: UNKNOWN	BUILDER: UNKNOWN	
STYLE: 19 CENT. VERNACULAR	FORM/PLAN TYPE: 4 BAY X 1 BAY	
	SYMMETRICAL MASS	5
	RECTANGULAR PLAN	
	CENTER HALL	
	UNDER 1000 SF	
NUMBER OF STORIES: 3.0		
FOUNDATION: STONE		
EXT. WALL FABRIC: STONE ASHLAR BOND	ASPHALT SIDING	
FENESTRATION: 1 OVER 1	6 OVER 6 DOUBLE HUNG WIND	WOO

EXT. WALL FABR	IC: STONE ASHLAR BOND	ASPHALT SIDING	
FENESTRATION:	1 OVER 1	6 OVER 6	DOUBLE HUNG WINDO
	RECTANGULAR OPENING	PLAIN SURROUND	
ROOF TYPE:	GABLE	W/ ASPHALT SHINGLES	
CHIMNEYS:	PLAIN	BOTH SIDES INTERIOR	

PHOTO NEGATIVE FILE # 9/241-4

MAP <INDICATE NORTH>



ADDITIONAL ARCHITECTURAL DESCRIPTION:

SIMPLE SHED ROOF PORCH HAS SQUARE POSTS. THIRD FLOOR WINDOWS ARE 3 OVER 3 DOUBLE HUNG. THIS IS ONE OF FOUR HOUSES TO UTILIZE A STONE FIRST STORY WITH WOOD FRAME UPPER LEVELS.

SMALL LOT FENCING RETAINING WALLS 30-60° FROM LOT LINE

SURROUNDING ENVIRONMENT: SCATTERED BLDGS. WOODLAND ACROSS ROAD TO CANAL NOT SEEN FROM CANAL

SIGNIFIC ANCE:

ARCHITECTURAL SIGNIFICANCE: NOTABLE

THE ONLY DUPLEX ALONG THIS SECTION OF THE CANAL THIS STRUCTURE IS MORE TYPICAL OF THE WORKER HOUSING FOUND IN LAMBERTVILLE. ORIGINAL INTEGRITY PARTIALLY COMPROMISED BY LATER ALTERATIONS. NEVERTHELESS THE HOUSE ADDS TO THE 19TH CENTURY AMBIANCE OF THE AREA.

ORIGINAL USE: RES. LIGHT ZONING: PRESENT USE: RES. LIGHT

REGISTER ELIGIBILITY: PART OF DISTRICT

THREATS TO SITE:

COMMENTS :

```
REFERENCES: CORNELL MAP OF HUNTERDON CO. - 1851
LAKE & BEERS MAP OF PHILADELPHIA & TRENTON - 1860
EVERTS & STEWART ATLAS OF HUNTERDON CO. - 1873
PUGH & DOWNING MAP OF HUNTERDON CO. - 1902
```

RECORDED BY: STEVEN BAUER & DAVID GIBSON DATE: 1979 - 1980 ORGANIZATION: DELAWARE & RARITAN CANAL COMMISSION

		the second s
NEW JERSEY OFFICE OF HISTORIC PRESERVA INDIVIDUAL STRUCTURE SURVEY FORM	TION HISTORIC SITES	INVENTORY #
HISTORIC NAME: LOCATION: ROUTE 29	COMMON NAME: G NIC MILE 0. 0. 5 BLOCK	
CHALITY/COUNTY: RAVEN ROCK, DEL/ GS CUAD: LUMBERVILLE OWNER/ADDRESS: NICKLEN, GEOFFREY P	UTM REFERENCES:	
RR2, BOX 413, STOCKTON		
DESCRIPTION STRUCTURES PRESENT:SINGLE FAMILY HOUSE		
	SOURCE OF DATE: VI BUILDER: UNKNOWN	SUAL
STYLE: 19 CENT. VERNACULAR		9 BAY X 1 BAY ASYMMETRICAL MASS RECTANGULAR PLAN CENTER HALL BETWEEN 1000 & 2000
NUMBER OF STORIES: 2.0 FOUNDATION: STONE		

EXT. WALL FABRIC: CLAPBOARD	STUCCO	STONE ASHLAR BOND
FENESTRATION: 6 OVER 6	DOUBLE HUNG WINDOW	RECTANGULAR OPENING
PLAIN SURROUND	SHUTTERS	
ROOF TYPE: GABLE	W/ WOOD SHINGLES	W/ ASPHALT SHINGLES
CHIMNEYS: PLAIN	IN CENTER	RIGHT SIDE INTERIOR

PHOTO NEGATIVE FILE # 91241-5

MAP <INDICATE NORTH>





ADDITIONAL ARCHITECTURAL DESCRIPTION:

GROUP OF THREE ROW HOUSES WHICH HAVE BEEN COMBINED INTO ONE STRUCTURE. THE LEFT TWO THIRDS OF THE BUILDING SHARE A COMMON CORNICE AND ROOF. THE FIRST FLOOR WINDOWS ARE NOT ALIGNED; HOWEVER, THE SECOND FLOOR WINDOWS ARE. THE LEFT MOST BUILDING HAS WALLS OF STONE WHILE THE CENTER SECTION HAS FIRST FLOOR WALLS OF STONE COVERED WITH STUCCO AND SECOND FLOOR WALLS OF CLAPBOARD. THE RIGHT MOST STRUCTURE IS WOOD FRAME ON TOP OF AN EXPOSED STONE BASEMENT. THERE IS EVIDENCE ON THE LEFT PORTION OF A PORCH OR HOOD, ALTHOUGH IF IT WAS AN ORIGINAL FEATURE IS NOT KNOWN. THE CENTER SECTION HAS A SHED ROOF HOOD WHICH DATES FROM THE 1970'S AND THE RIGHT SECTION HAS A SHED ROOF PORCH. IN ADDITION THE RIGHT SECTION HAS A HOIST DORMER WITH GABLE ROOF ON RIGHT SIDE OF ROOF

LARGE LOT RETAINING WALLS 30-60° FROM LOT LINE

SURROUNDING ENVIRONMENT: SCATTERED BLDGS. WOODLAND ACROSS ROAD TO CANAL NOT SEEN FROM CANAL

SIGNIFIC ANCE:

ARCHITECTURAL SIGNIFICANCE: NOTABLE

UNIQUE COMBINATION OF THREE STRUCTURES INTO ONE. LEFT AND CENTER SECTIONS ARE GOOD EXAMPLES OF THE STONE I HOUSE FAIRLY COMMON AMONG OLDER HOUSES IN THE DELAWARE RIVER VALLEY. UNUSUAL HOIST DORMER ON RIGHT SECTION OF BUILDING. 19TH CENTURY INTEGRITY HAS REMAINED BASICALLY INTACT AND THE STRUCTURE ADDS TO THE AMBIANCE OF THE AREA.

ORIGINAL USE: RES. LIGHT ZONING: PRESENT USE: RES. LIGHT

REGISTER ELIGIBILITY: PART OF DISTRICT

A CALL AND A COMPANY AND A CALL A

THREATS TO SITE:

COMMENTS :

REFERENCES: CORNELL MAP OF HUNTERDON CO. - 1851 LAKE & BEERS MAP OF PHILADELPHIA & TRENTON - 1860 EVERTS & STEWART ATLAS OF HUNTERDON CO. - 1873 PUGH & DOWNING MAP OF HUNTERDON CO. - 1902

RECORDED BY: STEVEN BAUER & DAVID GIBSON DATE: 1979 - 1980 ORGANIZATION: DELAWARE & RARITAN CANAL COMMISSION

NEW JERSEY OFFICE OF HISTORIC PRESERVAT INDIVIDUAL STRUCTURE SURVEY FORM	I ON HIGHORIC GITLE INVENTORT #
HISTORIC NAME:	COMMON NAME:
LOCATION: ROUTE 29	MILE D. O. 6 BLOCK 0046 LOT 00008
NICIPALITY/COUNTY: RAVEN ROCK, DELAN	ARE TWP., HUNTERDON CO.
SGS QUAD: LUMBERVILLE	UTM REFERENCES:
OWNER/ADDRESS: MAGILL, ROBERT R SUGAN RD, NEW HOPE, PA	ZONE/NORTHING/EASTING
DESCRIPTION	
STRUCTURES PRESENT: SINGLE FAMILY HOUSE	W/ OUT BUILDINGS SHED
CONSTRUCTION DATE: C. 1860	SOURCE OF DATE: MAPS
ARCHITECT: UNKNOWN	BUILDER: UNKNOWN
STYLE: 19 CENT. VERNACULAR	FORM/PLAN TYPE: 5 BAY X 1 BAY
	SYMMETRICAL MASS
	RECTANGULAR PLAN
	AFF-CENTED HALL
	OFF-CENTER HALL

NUMBER OF STOR	RIES: 2.0			
FOUNDATION: ST	ONE			
EXT. WALL FABR	IC: CLAPBOARD			
FENESTRATION:	6 OVER 6	DOUBLE HUNG WINDOW	RECTANGULAR	OPENING
	PLAIN SURROUND			
ROOF TYPE:	GABLE	STANDING SEAM METAL		
CHIMNEYS :	CORBELLED	BOTH SIDES INTERIOR		

PHOTO NEGATIVE FILE # 91241-6

MAP <INDICATE NORTH>



ADDITIONAL ARCHITECTURAL DESCRIPTION:

PORCH HAS TURNED POSTS WITH SIMPLE L-SHAPED KNEE BRACES. THE BUILDING APPEARS TO HAVE BEEN CONSTRUCTED IN TWO SECTIONS, AS EVIDENCED BY THE TWO FRONT, ALTHOUGH IT CANNOT BE DETERMINED WHICH SECTION IS OLDER. DOOR TO RIGHT HAS A LATE 19TH CENTURY WOOD SCREEN DOOR, A FEATURE EXTREMELY RARE.

SMALL LOT FENCING RETAINING WALLS 30-60" FROM LOT LINE

SURROUNDING ENVIRONMENT: RESIDENTIAL WOODLAND ACROSS ROAD TO CANAL NOT SEEN FROM CANAL

FICS :

ARCHITECTURAL SIGNIFICANCE: NOTABLE

AN EXAMPLE OF A MID19TH CENTURY VERNACULAR HOUSE WHICH HAS RETAINED ITS 19TH CENTURY INTEGRITY. ADDS TO THE AMBIANCE OF THE AREA.

ORIGINAL USE: RES. LIGHT ZONING: PRESENT USE: RES. LIGHT

REGISTER ELIGIBILITY: PART OF DISTRICT

THREATS TO SITE:

COMMENTS:

REFERENCES: LAKE & BEERS MAP OF PHILADELPHIA & TRENTON - 1860 EVERTS & STEWART ATLAS OF HUNTERDON CO. - 1873 PUGH & DOWNING MAP OF HUNTERDON CO. - 1902

RECORDED BY: STEVEN BAUER & DAVID GIBSON DATE: 1979 - 1980 ORGANIZATION: DELAWARE & RARITAN CANAL COMMISSION

	RUCTURE SURVEY FORM		
HISTORIC NAME:	:	COMMON NAME: R TU	USCHE HOUSE
LOCATION : ROUT	TE 29	MILE 0. 0. 7 BLOCK 0046 LOT 00007	
		DELAWARE TWP., HUNTERDO	ON CO.
	MBERVILLE	UTM REFERENCES:	
OWNER/AD DRESS:	RUDOLF, TUSCHE RDZ, STOCKTON	2	ZONE/NORTHING/EASTING
DESCRIPTION			
	ESENT:SINGLE FAMILY	HOUSE	
	DATE: C. 1860		ADS
ARCHITECT: UNK		BUILDER: UNKNOWN	
	T. VERNACULAR	FORM/PLAN TYPE:	
STILE: 19 CENT	· VERNALULAR	FURMITLAN HITE.	ASYMMETRICAL MASS
			RECTANGULAR PLAN
			SIDE HALL Between 1000 & 2000
NUMBER OF STOR	RIES: 3.0		
FOUNDATION: ST			
	RIC: CLAPBOARD		
FENESTRATION:		DOUBLE HUNG WINDOW	RECTANGULAR OPENING
	PLAIN SURROUND		
ROOF TYPE:	GABLE	W/ ASPHALT SHINGLES	
CHIMNEYS:		W/ CHIMNEY POTS	RIGHT SIDE INTERIOR

MAP

<INDICATE NORTH>

PHOTO NEGATIVE FILE # 91241-7



ADDITIONAL ARCHITECTURAL DESCRIPTION:

OVERBEARING FRONT PORCH, C 1920 HAS SQUARE POSTS WHICH SIT ATOP A LOW WALL. BOTH HAVE BEEN STUCCOED.

SMALL LOT 30-60" FROM LOT LINE

SURROUNDING ENVIRONMENT: RESIDENTIAL WOODLAND ACROSS RCAD TO CANAL NOT SEEN FROM CANAL

SIGNIFIC ANCE:

ARCHITECTURAL SIGNIFICANCE: NONE

ORIGINAL CONDITION COMPROMISED BY LATER ALTERATIONS.

ORIGINAL USE: RES. LIGHT ZONING: RES. LIGHT PRESENT USE: RES. LIGHT

REGISTER ELIGIEILITY: PART OF DISTRICT

THREATS TO SITE:

COMMENTS :

REFERENCES: LAKE & BEERS MAP OF PHILADELPHIA & TRENTON - 1860 EVERTS & STEWART ATLAS OF HUNTERDON CO. - 1873 PUGH & DOWNING MAP OF HUNTERDON CO. - 1902

RECORDED BY: STEVEN BAUER & DAVID GIBSON DATE: 1979 - 1980 ORGANIZATION: DELAWARE & RARITAN CANAL COMMISSION

NEW JERSEY OFFICE OF HISTORIC PRESERVA INDIVIDUAL STRUCTURE SURVEY FORM	TION HISTORIC SITES INVENTORY #
HISTORIC NAME: LOCATION: ROUTE 29	COMMON NAME: L VAN ASSEN HOUSE MILE D. O. 8 BLOCK 0046 LOT 00006
NICIPALITY/COUNTY: RAVEN ROCK, DELA SGS QUAD: LUMBERVILLE OWNER/ADDRESS: VAN ASSEN, LOUIS G RD2, BOX 424, STOCKTON	UTM REFERENCES:
DESCRIPTION STRUCTURES PRESENT:SINGLE FAMILY HOUSE	
CONSTRUCTION DATE: C. 1860	SOURCE OF DATE: MAPS
ARCHITECT: UNKNOWN	BUILDER: UNKNOWN
STYLE: 19 CENT. VERNACULAR	FORM/PLAN TYPE: 3 BAY X 3 BAY W/ FLUSH 3 BAY WIN W/ 3 BAY WING ASYMMETRICAL MASS RECTANGULAR PLAN BETWEEN 2000 & 300
NUMBER OF STORIES: 3.0	

FOUNDATION: STUCCO VENEER EXT. WALL FABRIC: CLAPBOARD STUCCO 9 OVER 6 6 OVER 6 FENESTRATION: PLAIN SURROUND RECTANGULAR OPENING ROOF TYPE: GABLE STANDING SEAM METAL CHIMNEYS: PLAIN RIGHT SIDE INTERIOR

DOUBLE HUNG WINDOW

MAP <INDICATE NORTH>



ADDITIONAL ARCHITECTURAL DESCRIPTION:

PHOTO NEGATIVE FILE # 91241-9

HOUSE HAS HAD EXTENSIVE ADDITIONS BUILT TO THE RIGHT, WHICH APPEAR TO DATE FROM THE MID 20TH CENTURY. ONE OF FOUR HOUSE WITH STONE FIRST FLOOR AND WOOD FRAME UPPER LEVELS. UNIQUE BARGE BOARD ALONG CORNICE.

LARGE LOT FENCING RETAINING WALLS 30-60" FROM LOT LINE

SURROUNDING ENVIRONMENT: RESIDENTIAL WOODLAND ACROSS ROAD TO CANAL NOT SEEN FROM CANAL

SIGNIFIC ANCE:

ARCHITECTURAL SIGNIFICANCE: NOTABLE

EXAMPLE OF A VERNACULAR HOUSE WITH CENTER ENTRANCE, AND UNIQUE BARGE BOARD TREATMENT ALONG CORNICE. ORIGINAL INTEGRITY TO THE STRUCTURE HAS BEEN PARTIALLY COMPROMISED BY THE EXTENSIVE ADDITIONS TO THE RIGHT. HOWEVER, THE ORIGINAL STRUCTURE ADDS TO THE 19TH CENTURY AMBIANCE OF THE AREA.

ORIGINAL USE: RES. LIGHT ZONING:

PRESENT USE: RES. LIGHT

REGISTER ELIGIBILITY: PART OF DISTRICT

THREATS TO SITE:

COMMENTS :

REFERENCES: LAKE & BEERS MAP OF PHILADELPHIA & TRENTON - 1860 EVERTS & STEWART ATLAS OF HUNTERDON CO. - 1873 PUGH & DOWNING MAP OF HUNTERDON CO. - 1902

RECORDED BY: STEVEN BAUER & DAVID GIPSON DATE: 1979 - 1980 11222.1 ORGANIZATION: DELAWARE & RARITAN CANAL COMMISSION

ATION HISTORIC SITES INVENTORY #
COMMON NAME:
MILE 0. 0. 9 BLOCK 0046 LOT 00005
AWARE TWP., HUNTERDON CO.
UTM REFERENCES:
ZONE/NORTHING/EASTING
E
SOURCE OF DATE: VISUAL
BUILDER: UNKNOWN
FORM/PLAN TYPE:

PHOTO NEGATIVE FILE # 91241-10

MAP <INDICATE NORTH>

store



ADDITIONAL ARCHITECTURAL DESCRIPTION:

SURROUNDING ENVIRONMENT: RESIDENTIAL WOODLAND ACROSS ROAD TO CANAL NOT SEEN FROM CANAL

SIGNIFICANCE:

ORIGINAL USE: RES. LIGHT ZONING: RES. LIGHT PRESENT USE: RES. LIGHT

REGISTER ELIGIBILITY: PART OF DISTRICT

THREATS TO SITE:

COMMENTS :

REFERENCES:

RECORDED BY: STEVEN BAUER & DAVID GIBSON DATE: 1979 - 1980 ORGANIZATION: DELAWARE & RARITAN CANAL COMMISSION

HISTORIC NAME:	COMMON NAME:		
LOCATION : QUARRY ROAD	MILE 0. 0.10 BLOCK 0046 LOT 00004		
NICIPALITY/COUNTY: RAVEN ROCK, DELA			
SGS QUAD: LUMBERVILLE	UTM REFERENCES:		
DWNER/ADDRESS: LASXLO, EDNA M RD2, STOCKTON	ZON E/NORTHING / EASTING		
DESCRIPTION			
STRUCTURES PRESENT: SINGLE FAMILY HOUSE			
CONSTRUCTION DATE: C. 1820	SOURCE OF DATE: LOCAL LEGEND		
ARCHITECT: UNKNOWN	BUILDER: UNKNOWN		
STYLE: 19 CENT. VERNACULAR	FORM/PLAN TYPE: 3 BAY X 2 BAY		
	SYMMETRICAL MASS		
	RECTANGULAR PLAN		
	CENTER HALL		
	CENTER BALL		

EXT. WALL FABRIC: CLAPBOARD FENESTRATION: 1 OVER 1 PLAIN SURROUND ROOF TYPE: GABLE CHIMNEYS:

STUCCO DOUBLE HUNG WINDOW RECTANGULAR OPENING

W/ ASPHALT SHINGLES

PHOTO NEGATIVE FILE # 91241-12

<INDICATE NORTH> MAP



ADDITIONAL ARCHITECTURAL DESCRIPTION:

THIS HOUSE HAS UNDERGONE NUMEROUS CHANGES AND ADDITIONS. THE STUCCO PORTION TO THE RIGHT APPEARS OLDEST, AS IT HAS STONE WALLS (COVERED WITH STUCCO AND AN INTERIOR CHIMNEY). THE WOOD FRAME PORTION TO THE LEFT LOOKS MID TO LATE 19TH CENTURY AND THE PORTION ALONG THE FRONT IS EARLY 20TH CENTURY.

SMALL LOT RETAINING WALLS 30-60' FROM LOT LINE

SURROUNDING ENVIRONMENT: RESIDENTIAL WOODLAND ACROSS RCAD TO CANAL NOT SEEN FROM CANAL

SIGNIFIC ANCE:

ARCHITECTURAL SIGNIFICANCE: NOTABLE

EXAMPLE OF A SIMPLE VERNACULAR HOUSE WHICH HAS UNDERGONE NUMEROUS ALTERATIONS TO MEET CHANGING FAMILY NEEDS. ORIGINAL INTEGRITY IS PARTIALLY COMPROMISED BY LATER ALTERATIONS, NONETHELESS THE BUILDING STILL ADDS TO THE 19TH CENTURY AMBIANCE OF THE AREA.

ORIGINAL USE: RES. LIGHT ZONING: RES. LIGHT PRESENT USE: RES. LIGHT

REGISTER ELIGIBILITY: PART OF DISTRICT

THREATS TO SITE:

COMMENTS :

REFERENCES: CORNELL MAP OF HUNTERDON CO. - 1851 LAKE & BEERS MAP OF PHILADELPHIA & TRENTON - 1860 EVERTS & STEWART ATLAS OF HUNTERDON CO. - 1873 PUGH & DOWNING MAP OF HUNTERDON CO. - 1902

RECORDED BY: STEVEN BAUER & DAVID GIBSON DATE: 1979 - 1980 ORGANIZATION: DELAWARE & RARITAN CANAL COMMISSION

NEW JERSEY OFFICE OF HISTORIC PRE INDIVIDUAL STRUCTURE SURVEY FORM	SERVATION HISTORIC SITE	S INVENTORY #	
HISTORIC NAME: LOCATION: QUARRY ROAD	COMMON NAME: LAS MILE 0. 0.11 BL	XLO HOUSE OCK 0046 LOT 00004	
CHICIPALITY/COUNTY: RAVEN ROCK, GS GUAD: LUMBERVILLE	DELAWARE TWP., HUNTERD UTM REFERENCES:	ON CO.	
UWNER/ADDRESS: LASXLO, EDNA RD2, STOCKTON		ZONE/NORTHING/EASTING	
DESCRIPTION			
STRUCTURES PRESENT: SINGLE FAMILY			
CONSTRUCTION DATE: C. 1820		SOURCE OF DATE: VISUAL	
ARCHITECT: UNKNOWN	BUILDER: UNKNOWN		
STYLE: 19 CENT. VERNACULAR	FORM/PLAN TYPE:	5 BAY X 1 BAY ASYMMETRICAL MASS RECTANGULAR PLAN SIDE ENTRANCE UNDER 1000 SF	
NUMBER OF STORIES: 2.0			
FOUNDATION: STONE	STUCCO		
EXT. WALL FABRIC: CLAPBOARD	STUCCO	STONE ASHLAR BOND	

EXT. WALL FABRIC: CLAPBOARD STUCCO STONE ASHLAR BOND FENESTRATION: 6 OVER 6 DOUBLE HUNG WINDOW RECTANGULAR OPENING PLAIN SURROUND ROOF TYPE: GABLE W/ ASPHALT SHINGLES CHIMNEYS: PLAIN RIGHT SIDE INTERIOR

PHOTO NEGATIVE FILE # 9/241-1

MAP <INDICATE NORTH>



ADDITIONAL ARCHITECTURAL DESCRIPTION:

HOUSE APPEARS TO HAVE BEEN BUILT IN TWO SECTIONS. THE THREE BAYS TO THE LEFT PROBABLY WERE BUILT FIRST AS EVIDENCED BY THE STONE FOUNDATION AND THE TWO DOORS. THE PORTION TO THE RIGHT AND THE SIMPLE PORCH PROBABLY WERE ADDED IN THE MID 19 CENTURY.

SMALL LOT RETAINING WALLS 30-60" FROM LOT LINE

SURROUNDING ENVIRONMENT: RESIDENTIAL WOODLAND ACROSS ROAD TO CANAL VIEWED FROM CANAL

SIGNIFIC ANCE:

ARCHITECTURAL SIGNIFICANCE: NOTABLE

EXAMPLE OF A SIMPLE VERNACULAR HOUSE WHICH HAS UNDERGONE ADDITIONS TO MEET CHANGING FAMILY NEEDS. ORIGINAL INTEGRITY IS BASICALLY UNCOMPROMISED BY LATER ALTERATIONS AND THE HOUSE ADDS TO THE 19 CENTURY AMBIANCE OF THE AREA.

ORIGINAL USE: RES. LIGHT ZONING:

PRESENT USE: RES. LIGHT

REGISTER ELIGIBILITY: PART OF DISTRICT

THREATS TO SITE:

COMMENTS :

REFERENCES: CORNELL MAP OF HUNTERDON CO. - 1851 LAKE & BEERS MAP OF PHILADELPHIA & TRENTON - 1860 EVERTS & STEWART ATLAS OF HUNTERDON CO. - 1873 PUGH & DOWNING MAP OF HUNTERDON CO. - 1902

RECORDED BY: STEVEN BAUER & DAVID GIESON DATE: 1979 - 1980 ORGANIZATION: DELAWARE & RARITAN CANAL COMMISSION PHR-8-300 (11-78)

United States Department of the Interior Heritage Conservation and Recreation Service

National Register of Historic Places Inventory—Nomination Form

For HCRS use only received date entered

NJ 08625

state

See instructions in How to Complete National Register Forms Type all entries—complete applicable sections

109 West State St., Trenton

1. Name

historic Port Mercer Section--Delaware and Raritan Canal Historic District

and/or common

city, town

2. Location			
street & number Quakerbridge Roa	ad at D & R Canal		not for publication
city, town Port Mercer	vicinity of	congressional district	
state New Jersey co	de county	Mercer	code
3. Classification			
Category Ownership district public building(s) private structure both site Public Acquisition object in process being considered	Status _X_ occupied unoccupied work in progress Accessible _X_ yes: restricted yes: unrestricted no	Present Use agriculture commercial educational entertainment government industrial military	museum park private residence religious scientific transportation other:
4. Owner of Prope	rty		
street & number	vicinity of	state	New Jersey
5. Location of Leg			
	rence Township, Munici	ipal Building	
I. Lawrenceville 2. Princeton Junction	j 2	state	New Jersey
6. Representation	in Existing S	Surveys	
NJHSI D&R Canal	has this prop	perty been determined ek	egible? <u> </u>
late 1979-1981		federal _X stat	te county local

xerculent

Y NOT Award

DESCRIPTION:

The Port Mercer section of the Delaware and Raritan Canal Historic District is a small section of land lying on the southern side of the Delaware and Raritan Canal. The nine structures in the district are clustered at the intersection of Quakerbridge Road and the canal. All of the structures are residential and the density is quite low. Built as a direct result of the construction of the canal, Port Mercer, with its loading basin, became a small commercial center for the surrounding countryside. The vernacular nature of the structures is indicative of the district's past. When the canal ceased operation the town's prosperity failed and activity ceased. The area has been spared much further development, isolated as it is from the 20th century transportation patterns. There is only a modest prospect for archeological findings.

Most of the buildings are two stories and contain between one and two thousand square feet of living space. All are wood frame. The structures address the roads in a similar fashion with 10 to 30' setbacks and are situated on lots averaging 100' in width. The well-maintained lawns are defined by modest fences and hedges or other landscape features.

Most dates and building activities are based on mapping information rather than on visual association with prevalent styles in American architectures. The one building which can be classified with a style is the John A. D. Crater house (28.93.02). This house, built in 1850, reflects the Greek Revival Style complete with one bay porch, entrance with side lights, transom and pilasters, and third story frieze windows below the dentiled cornice. The remaining houses are quite varied in their massing and floor plans. They be noted, range from the J. A. Arrowsmith house (28.28.01) with 3 bays and side hall, to the J. Cleary house (28.71.02) with 3 bays and center entrance. The bridgetender's house (28.71.01) is only two bays wide. Two houses (28.93.04 and 28.93.05) are four bays wide and the old inn (2893.05) was originally 3 bays wide with a side hall but has a 19th century 2 bay addition.

The district is distinguished from the surrounding area as it is a built-up section in the middle of open farm land and fields.

SIGNIFICANCE:

The Port Mercer historic district is a direct result of the construction of the Delaware and Raritan Canal. Primarily a rural, sparcely populated area in the 18th and early 19th centuries consisting of several farms, the completion of the canal in 1834 and the location of a loading basin at this point, like Princeton Basin, Port Mercer provided the farmers and the nearby community of Lawrenceville with a vital link to other cities. Serving as a transhipment point for goods, a small community developed which prospered as the canal grew, and declined as the canal fladed. Port Mercer, although a ghost of its former bustling self, is nonetheless a collection of 19th century buildings which give testament to the economic power of the canal.

Port Mercer carries and indelible mark of its long-gone past in its very name. Here, in the middle of farm fields, apparently as land locked as Nebraska, sits a settlement that reveals its tie to the D & R Canal by calling itself a port. Port Mercer is typical of the small-scale communities that developed at various places along the canal, serving as transhipment points for the goods needed or sold by surrounding farmers. It is well preserved, retaining its sense of definition as a separate canal settlement.

HISTORY:

The history of Port Mercer reflects that of the Delaware and Raritan Canal. The site of a loading basin, prosperity grew at Port Mercer as the canal prospered, bringing logs for the saw mill and coal for the local residents. But as the canal faded into oblivion when faced with the cheaper and faster railroads, Port Mercer's prosperity faded. The old store closed and was then torn down and the old coal yard, saw mill and lime kiln were abandoned, so that all that remains are the houses.

Before the canal was built the area was farmland. However, most of the farm houses in this area were located along the Brunswick Pike (Route 1), so there was little development along the route of the canal. Province Line Road originally crossed the canal further south than it does now, near where the present road makes the sharp turn before following the canal tow path. According to Mr. Lee Marchasi, who has lived in Port Mercer for over sixty years, he remembers as a boy hearing the older residents talking about the original crossing and a bridgetender's house located there. After crossing the canal the old road meandered towards the Brunswick Pike along the lane currently serving Mr. Marchasi's farm.

In 1840 Alfred Applegate started a store at a location adjacent to the present bridge, indicating that the old route was changed by that time. The store remained until 1848 when it was closed for a couple of years, then reopened in 1850 with John A. D. Crater as the new owner. In addition to the store, Crater built an inn in 1850 and his own house shortly thereafter.

Theold inn served the food and lodging needs of the canal boat tenders and any passengers travelling between Trenton and New Brunswick. Remodelled in 1861 by Samuel Smith, it became a residence for Richard Cook in

The Port Mercer basin was located to the north of the bridge and on the old maps are notations for coal yards and lime kilns. In addition, Mr. Marchasi remembers hand operated derricks at both the basin and to the south of the present bridgetender's house. Also, to the south was a barn for mules and what was known as the "Spring House". It is thought by Mr. Marchasi that this was the bridgetender's house at the original bridge. With continuing losses, the Pennsylvania Railroad ceased operation of the canal in 1932 and the area's prosperity died. The inn had long since become a house, and in the 1940's the store was torn down. The mule barn, "Spring House", and coal yards have all disappeared, leaving only the bridgetender's house and five other houses. Since that time two new houses have been built, one by Princeton architect Harrison J. Uhl, Jr., which overlooks the basin. The bridgetender's house is currently undergoing restoration by the Lawrenceville Historical Society.

TARGET ALL THE TALL THE THE TARGET ALL THE

8. Significance

1800-1899 1900- Specific dates	commerce	exploration/settlement industry invention Builder/Architect	politics/government	theater transportation other (specify)
1600-1699 1700-1799	architecture	education engineering	military music	social/ humanitarian
Period prehistoric 1400–1499 1500–1599	Areas of Significance—C archeology-prehistoric archeology-historic agriculture	heck and justify below community planning conservation economics	landscape architecture law literature	religion science sculpture

Statement of Significance (in one paragraph)

MAJOR BIBLIOGRAPHICAL REFERENCES

Otley, J.W. and Keily, J. Map of Mercer County, NJ 1849

Lake, D. J., and Beers, S. N., Map of the Vicinity of Philadelphia and Trenton, Philadelphia, PA, 1860

Everts and Stewart, Combination Atlas Map of Mercer County, NJ, Beers, Comstock, and Cline, New York, 1875 \$ 1890

Woodward and Hogeman, <u>History of Burlington and Mercer Counties</u>, Everts and Peck, Publishers, Philadelphia, PA, 1883

McKelvey, William J., <u>Delaware and Raritan Canal</u>, Canal Press Inc, York PA, 1975 Mercer County Deeds, Mercer County Courthouse, Trenton, NJ

V um producon Mp of Prinator Bibin 1854

/ Rocheambraw 1781

RR

? Read Returns 1811 - santon's Mill - state Library ? minute Books of DER Canal Co - Penn Co. Phila, PA. ? 1852 Belvidere - Delaware Railroad - survey mgs? 1873 PED V Consell prop of Handredon Co 1851 take " Beens of Phila 5 Die to 1860 V Event " Stewart Atlas of Aunterdan Co - 18 73 V Righ & Ononig organs " " - 1902. 1? Carvas white D'R anney 1834 - one with blogs on it? Ren RR & Cander - Ambry RR ? Survey myss JA RES?

VERBAL BOUNDARY DESCRIPTION:

The Port Mercer Section of the Delaware and Raritan Canal historic district begins at the junction of the canal with the western property line of block 45 lot 26. Proceeding southwest along this property line the southern boundary of the district border turns and runs parallel to the canal to Quakerbridge Road. Jogging to the south at Quakerbridge Road the boundary continues in a northeasterly direction along the rear property lines of block 7 lots 20 and 19. At lot 19 the canal district boundary turns and continues in a northwesterly direction until it rejoins the canal.

The northern boundary of this section of the canal district is a continuation of the property line between lands owned by the State of New Jersey and those owned by private citizens. In addition at Port Mercer along the northern boundary is a road known as Province Line Road and Quakerbridge Road which parallels the canal intersecting Quakerbridge Road.

MAJOR BIBLIOGRAPHICAL REFERENCES:

Otley, J. W. and Keily, J., Map of Mercer County, New Jersey 1849

Lake, D. J., and Beers, S. N., Map of the Vicinity of Philadelphia and Trenton 1862

Everts and Stewart, Combination Atlas Map of Mercer County, NJ, Comstock & Cline, New York, 1875

Woodward and Hogeman, History of Burlington and Mercer Counties, Everts and Peck, Publishers, Philadelphia, PA 1883

McKelvey, William J., Delaware and Raritan Canal, Canal Press, Inc., York PA 1975

Mercer County Deeds, Mercer County Courthouse, Trenton, NJ

Will Research, New Jersey State Archives, Trenton, NJ

Oral History with Mr. Lee Marchasi, Quakerbridge Road, Port Mercer, NJ

Oral History with Miss Ann Vaccaro, Quakerbridge Road, Port Mercer, NJ

BM

1 Otley ? Killy of Domuset Co - 1850 take Beers of thits & mentin 1860 1 Beers Attas of Domerant 1823

9. Major Bibliographical References

See attached sheet.

10. Geograph	ical Data		
Acreage of nominated property Auadrangle name Prince IMT References		r i	Quadrangle scale 1:24000
Zone Easting N		+ ^B ∠ Zo	ne Easting Northing
		- F H	
See attached sheet	and justification		
ist all states and counties			or county boundaries
late	code	county	code
	code	county	code
tate	code		
1. Form Prep	code	county	
ante 1. Form Prep ame/title David Gibson	code ared By	county	
ante 1. Form Prep me/title David Gibson rganization Delaware and 25 Calbour	code ared By and Steven Bau Raritan Canal	county	code
ame/title David Gibson rganization Delaware and treet & number 25 Calhour Trenton	code ared By and Steven Bau Raritan Canal	county	code date 1 Nov 80
ame/title David Gibson rganization Delaware and treat & number 25 Calhour try or town Trenton	code ared By and Steven Bau Raritan Canal n St.	county Jer Commission	code date 1 Nov 80 telephone 609-292-2101 NJ

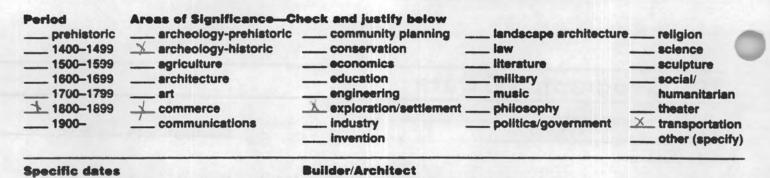
State Historic Preservation Officer signature

- 0 al cl11

A 6

title	date
For HCRS use only I hereby certify that this property is incl	uded in the National Register
作"你,我就能能会??	date
Keeper of the National Register	
Attest: Chief of Registration	date

8. Significance



.

.

4

ADDAR 1000000000000

Statement of Significance (in one paragraph)

INDIVIDUAL STRUCTURE SURVEY FORM	
HISTORIC NAME: BRIDGETENDERS HOUSE CATION: QUAKERBRIDGE ROAD	COMMON NAME: BRIDGETENDERS HOUSE MILE 28.71. 1 BLOCK 0045 LOT 00018
MUNICIPALITY/COUNTY: PORT MERCER, L	AWRENCE TWP MERCER CO.
US65 QUAD: PRINCETON	UTM REFERENCES:
OWNER/ADDRESS: DEPT OF ENVIROMENTAL 1301 PARKSIDE, TRENTO	
DESCRIPTION	
STRUCTURES PRESENT: SINGLE FAMILY HOU	
CONSTRUCTION DATE: C. 1850	SOURCE OF DATE: DATE CANAL BUILT
ARCHITECT: UNKNOWN	BUILDER: UNKNOWN
STYLE: 19 CENT. VERNACULAR	FORM/PLAN TYPE: 2 BAY X 2 BAY
	SYMMETRICAL MASS
	RECTANGULAR PLAN
	SIDE HALL
and the second s	BETWEEN 1000 & 200

NUMBER OF STORIES: 2.5 FOUNDATION: STUCCO VENEER EXT. WALL FABRIC: CLAPBOARD FENESTRATION: 6 OVER 6 PLAIN SURROUND ROOF TYPE: GABLE CHIMNEYS: PLAIN

DOUBLE HUNG WINDOW SHUTTERS RECTANGULAR OPENING

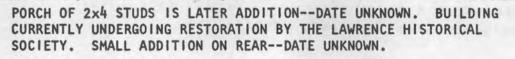
IN CENTER

PHOTO NEGATIVE FILE # 48516-27

MAP <INDICATE NORTH>



ADDITIONAL ARCHITECTURAL DESCRIPTION:



SMALL LOT 0-10' FROM LOT LINE

SURROUNDING ENVIRONMENT: SCATTERED BLDGS. AGRICULTURAL ADJOINING CANAL VIEWED FROM CANAL

SIGNIFICANCE:

ARCHITECTURAL SIGNIFICANCE: NOTABLE

GOOD EXAMPLE OF SIMPLE VERNACULAR 2 BAY 2 ROOM "SHOT GUN" TYPE HOUSE. UNUSUAL FEATURE OF NO WINDOWS ON THE SECOND FLOOR OF FRONT ELEVATION UNIQUE TO THIS HOUSE ALONG CANAL. UNLIKE ANY EXISTING CANAL HOUSES. ADDS TO THE 19TH CENTURY AMBIANCE OF THE CANAL.

HISTORICAL SIGNIFICANCE: OUTSTANDING

HOUSE WHERE THE BRIDGETENDER LIVED. HIS JOB DEMANDED CONSTANT ATTENTION AND HIS RESPONSIBILITIES WERE TO RAISE THE DRAW BRIDGE (WHICH USED TO BE LOCATED OVER THE CANAL) TO ALLOW BARGES TO PROCEED ALONG THE CANAL, THUS CONTROLLING TRAFFIC.

ORIGINAL USE: RES. LIGHT ZONING: RES. LIGHT PRESENT USE: RES. LIGHT

REGISTER ELIGIBILITY: PART OF DIST.

THREATS TO SITE:

COMMENTS:

REFERENCES: OTLEY & KEILY MAP OF MERCER CO. - 1849 LAKE & BEERS MAP OF PHILADELPHIA & TRENTON - 1860 EVERTS & STEWART ATLAS OF MERCER CO. - 1875

RECORDED BY: STEVEN BAUER & DAVID GIBSON DATE: 1979 - 1980 ORGANIZATION: DELAWARE & RARITAN CANAL COMMISSION

NEW JERSEY OFFICE OF HISTORIC PRESERVATION HISTORIC SITES INVENTORY # INDIVIDUAL STRUCTURE SURVEY FORM HISTORIC NAME: J A ARROWSMITH HOUSE COMMON NAME: VACCARO HOUSE MILE 28.28. 1 BLOCK 0045 LOT 00022 MUNICIPALITY/COUNTY: PORT MERCER, LAWRENCE TWP., MERCER CO. UTM REFERENCES: USGS QUAD: PRINCETON OWNER/ADDRESS: VACCARO, JOHN ZONE/NORTHING/EASTING 4240 QUAKERBRIDGE ROAD. PRINCETON -------DESCRIPTION STRUCTURES PRESENT: SINGLE FAMILY HOUSE AGRICULTURE COMPLEX GARAGE BARN CONSTRUCTION DATE: C. 1850 SOURCE OF DATE: OWNER RECOLLECTION ARCHITECT: UNKNOWN BUILDER: UNKNOWN 3 BAY X 3 BAY STYLE: 19 CENT. VERNACULAR FORM/PLAN TYPE: ASYMMETRICAL MASS L SHAPED PLAN SIDE HALL BETWEEN 1000 & 2000 NUMBER OF STORIES: 2.5

 NUMBER OF STORIES: 2.5

 FOUNDATION: STUCCO VENEER

 EXT. WALL FABRIC: ASPHALT SHINGLES

 FENESTRATION: 6 OVER 6

 PLAIN SURROUND

 ROOF TYPE:
 GABLE

 CHIMNEYS:
 BOILER FLUE

HOTO NEGATIVE FILE # 48516-28

MAP <INDICATE NORTH>

RECTANGULAR OPENING



PORCH BUILT IN 1944 HAS COLUMNS WITH DORIC CAPITALS AND A SIMPLE GABLED ROOF. ENTRANCE HAS A 6 PANEL DOOR AND SIDELIGHTS.



RURAL FARM > 100" FRM LOT LINE FENCING

SURROUNDING ENVIRONMENT: AGRICULTURAL ADJOINING CANAL VIEWED FROM CANAL

SIGNIFICANCE:

ARHCITECTURAL SIGNIFICANCE: NOTABLE

GOOD EXAMPLE OF A VERNACULAR 3 BAY SIDE HALL HOUSE WHICH IS TYPICAL ALONG THE CANAL. ORIGINAL INTEGRITY PARTIALLY COMPROMISED BY ALTERATIONS. ADDS TO THE 19TH CENTURY AMBIANCE OF CANAL.

HISTORICAL SIGNIFICANCE: NOTABLE

BUILT FOR JAMES. H. ARROWSMITH, A PROMINENT LOCAL LANDOWNER AND FARMER. HE HAD PREVIOUSLY LIVED AT 28.28.02

ORIGINAL USE: RES. LIGHT ZONING: RES. LIGHT PRESENT USE: RES. LIGHT

REGISTER ELIGIBILITY: POSSIBLE

THREATS TO SITE:

COMMENTS:

REFERENCES: LAKE & BEERS MAP OF PHILADELPHIA & TRENTON - 1860 EVERTS & STEWART ATLAS OF MERCER CO. - 1875

RECORDED BY: STEVEN BAUER & DAVID GIBSON DATE: 1979 - 1980 ORGANIZATION: DELAWARE & RARITAN CANAL COMMISSION

NEW JERSEY OFFICE OF HISTORIC PRESERVA INDIVIDUAL STRUCTURE SURVEY FORM	TION HISTORIC SITES INVENTORY #
HISTORIC NAME: JAMES H ARROWSMITH HS LOCATION: 4276 QUAKERBRIDGE ROAD	
UNICIPALITY/COUNTY: PORT MERCER, LAU USGS QUAD: PRINCETON OWNER/ADDRESS: MARCHASI, LIBERO 4276 QUAKERBRIDGE ROAD	UTM REFERENCES: ZONE/NORTHING/EASTING
DESCRIPTION STRUCTURES PRESENT:SINGLE FAMILY HOUSE CONSTRUCTION DATE: C. 1775 ARCHITECT: UNKNOWN STYLE: 18 CENT. VERNACULAR W/INFLUENCES OF ITALIANATE	AGRICULTURE COMPLEX BARN SOURCE OF DATE: LOCAL LEGEND BUILDER: UNKNOWN FORM/PLAN TYPE: 5 BAY X 5 BAY ASYMMETRICAL MASS T SHAPED PLAN BETWEEN 1000 & 2000
NUMBER OF STORIES: 1.5 FOUNDATION: STONE EXT. WALL FABRIC: CLAPBOARD FENESTRATION: 6 OVER 6	OUBLE HUNG WINDOW RECTANGULAR OPENING

 PLAIN SURROUND
 DOUBLE HONG WINDOW
 RECTANGULAR OPENI

 ROOF TYPE:
 GABLE
 W/ BRACKETS
 W/ WOOD SHINGLES

 CHIMNEYS:
 PLAIN
 IN CENTER

SINDICATE NORTH>

PHOTO NEGATIVE FILE # 48516-35



ADDITIONAL ARCHITECTURAL DESCRIPTION:

HOUSE CONSTRUCTED IN THREE SECTIONS. THE OLDEST PART, PROBABLY BUILT BEFORE THE 1800'S, IS TO THE RIGHT AND CONTAINS THE KITCHEN, LARGE COOKING FIREPLACE (NOW INFILLED) AND A SET OF WINDING STAIRS. THE PORTION TO THE LEFT WAS PROBABLY BUILT IN THE FORST HALF OF THE 19TH CENTURY. LATER REAR WING BUILT IN 1940. IN ADDITION DORMER WINDOWS WERE ADDED IN 1940.

RURAL FARM > 100" FRM LOT LINE

SURROUNDING ENVIRONMENT: RURAL/OPEN SPACE AGRICULTURAL ADJOINING CANAL VIEWED FROM CANAL

SIGNIFICANCE:

ARCHITECTURAL SIGNIFICANCE: NOTABLE

EARLY EXAMPLE OF A VERNACULAR RURAL FARM HOUSE WHICH HAS BEEN ADDED TO AND 'MODERNIZED' TO MEET CHANGING FAMILY NEEDS AND SENSE OF ARCHITECTURAL STYLE. ORIGINAL INTERGITY HAS BEEN PARTIALLY COM-PROMISED BY LATER ALTERATIONS. ADDS TO THE 19TH CENTURY AMBIANCE OF THE CANAL.

HISTORICAL SIGNIFICANCE: NOTABLE

HOME OF S. CLARK AND LATER JAMES H. ARROWSMITH, BOTH OLD AND PROM-INENT LOCAL LANDOWNERS AND FARMERS. IN 1850 BECAME HOME OF HIS SON JAMES A. ARROWSMITH. PART OF THE ARROWSMITH FAMILY ALSO WERE EMPLOYED BY THE D & R CANAL COMPANY AS THE PORT MERCER BRIDGE-TENDERS.

ORIGINAL USE: RES. LIGHT ZONING: RES. LIGHT PRESENT USE: RES. LIGHT

REGISTER ELIGIBILITY: POSSIBLE

THREATS TO SITE:

COMMENTS :

REFERENCES: OTLEY & KEILY MAP OF MERCER CO. - 1849 LAKE & BEERS MAP OF PHILADELPHIA & TRENTON - 1860 EVERTS & STEWART ATLAS OF MERCER CO. - 1875 EVERTS & STEWART ATLAS OF MERCER CO. - 1890

RECORDED BY: STEVEN BAUER & DAVID GIBSON DATE: 1979 - 1980 ORGANIZATION: DELAWARE & RARITAN CANAL COMMISSION

HISTORIC NAME: J CLEARY HOUSE	COMMON NAME:
CATION: 4272 PROVINCE LINE ROAD	MILE 28.71. 2 BLOCK 0045 LOT 00026
MUNICIPALITY/COUNTY: PORT MERCER, LAWR	ENCE TWP MERCER CO.
USGS QUAD: PRINCETON	UTM REFERENCES:
OWNER/ADDRESS: VACCARO, JOSEPH	ZONE/NORTHING/EASTIN
4240 QUAKERBRIDGE ROAD.	PRINCETON
DESCRIPTION	
STRUCTURES PRESENT:SINGLE FAMILY HOUSE	W/ OUT BUILDINGS GARAGE
CONSTRUCTION DATE: C. 1860	SOURCE OF DATE: MAPS
ARCHITECT: UNKNOWN	BUILDER: UNKNOWN
STYLE: 19 CENT. VERNACULAR	FORM/PLAN TYPE: 3 BAY & 4 BAY
FILL IF CLAIR FLANGOLAN	SYMMETRICAL MASS
	IRREGULAR PLAN
	CENTER HALL
	BETWEEN 1000 \$ 200
NUMBER OF STORIES: 2.0	
FOUNDATION: CONCRETE	
VUNDATION. CONCRETE	

FOUNDATION: CONCRETE EXT. WALL FABRIC: ALUMINUM FENESTRATION: 6 OVER 6 PLAIN SURROUND ROOF TYPE: GABLE CHIMNEYS: CORBELLED

DOUBLE HUNG WINDOW SHUTTERS W/ ASPHALT SHINGLES RIGHT SIDE INTERIOR

RECTANGULAR OPENING

PHOTO NEGATIVE FILE # 48516-17

MAP

<INDICATE NORTH>



ADDITIONAL ARCHITECTURAL DESCRIPTION:

GABLED HOOD OVER DOOR BUILT IN 1948 WHEN ORIGINAL PORCH REMOVED. OLD PHOTO SHOWS PORCH WITH OPEN WEB WOOD SUPPORTS AND SCALLOPED BARGE BOARD ALONG MAIN CORNICE AND GABLE. REAR ROOM ADDED 1948 AND ALUMINUM SIDING DATES FROM 1965. CONSTRUCTED ON BRACED TIMBER, FRAME MORTISED AND TENDONED, WITH BRICK FILLED WALLS AND LIME PLASTER INTERIOR WALLS.

LARGE LOT 30-60' FROM LOT LINE

SURROUNDING ENVIRONMENT: SCATTERED BLDGS. AGRICULTURAL VIEWED FROM CANAL

SIGNIFICANCE:

ARCHITECTURAL SIGNIFICANCE: NONE

ORIGINAL INTEGRITY COMPROMISED BY REMOVAL OF PORCH AND ADDITIONS TO REAR.

ORIGINAL USE: RES. LIGHT ZONING: RES. LIGHT PRESENT USE: RES. LIGHT



THREATS TO SITE:

COMMENTS:

REFERENCES: LAKE & BEERS MAP OF PHILADELPHIA & TRENTON - 1860 EVERTS & STEWART ATLAS OF MERCER CO. - 1875

RECORDED BY: STEVEN BAUER & DAVID GIBSON DATE: 1979 - 1980 ORGANIZATION: DELAWARE & RARITAN CANAL COMMISSION NEW JERSEY OFFICE OF HISTORIC PRESERVATION HISTORIC SITES INVENTORY # INDIVIDUAL STRUCTURE SURVEY FORM COMMON NAME: CIFELLI HOUSE HISTORIC NAME: LOCATION: 4264 QUAKERBRIDGE ROAD MILE 28.71. 3 BLOCK 0045 LOT 00062 NUNICIPALITY/COUNTY: PORT MERCER. LAWRENCE TWP., MERCER CO. USGS QUAD: PRINCETON UTM REFERENCES: OWNER/ADDRESS: CIFELLI, ROBERT ZONE/NORTHING/EASTING 4264 QUAKERBRIDGE ROAD, PRINCETON DESCRIPTION STRUCTURES PRESENT: SINGLE FAMILY HOUSE SOURCE OF DATE: TOWN HALL CONSTRUCTIION DATE: 1950 ARCHITECT: UNKNOWN BUILDER: UNKNOWN STYLE: NO STYLE FORM/PLAN TYPE: FOUNDATION: EXT. WALL FABRIC: FENESTRATION: **ROOF TYPE:** CHIMNEYS:

PHOTO NEGATIVE FILE # 48516-14

MAP <INDICATE NORTH>



ADDITIONAL ARCHITECTURAL DESCRIPTION:

SURROUNDING ENVIRONMENT: SCATTERED BLDGS. AGRICULTURAL VIEWED FROM CANAL

SIGNIFICANCE:

ORIGINAL USE: RES. LIGHT ZONING: RES. LIGHT

PRESENT USE: RES. LIGHT

REGISTER ELIGIBILITY: NO

THREATS TO SITE:

COMMENTS:

REFERENCES:

RECORDED BY: STEVEN BAUER & DAVID GIBSON DATE: 1979 - 1980 ORGANIZATION: DELAWARE & RARITAN CANAL COMMISSION

INDIVIDUAL STRUCTURE SURVEY FORM	
HISTORIC NAME:	COMMON NAME: FORRESTER HOUSE
OCATION: 4261 QUAKERBRIDGE ROAD	MILE 28.93. 1 BLOCK 0007 LOT 00020
"UNICIPALITY/COUNTY: PORT MERCER. W. USGS QUAD: PRINCETON	WINDSOR TWP MERCER CO. UTM REFERENCES:
OWNER/ADDRESS: NORTHROP, MARGARET W 4263 QUAKERBRIDGE ROAD	ZONE/NORTHING/EASTING
DESCRIPTION	
STRUCTURES PRESENT:SINGLE FAMILY HOUSI	the second s
CONSTRUCTION DATE: UNKNOWN	SOURCE OF DATE: UNKNOWN
ARCHITECT: UNKNOWN	BUILDER: UNKNOWN
STYLE: 19 CENT. VERNACULAR	FORM/PLAN TYPE: 2 BAY X 3 BAY ASYMMETRICAL MASS L SHAPED PLAN
	BETWEEN 1000 \$ 2000

NUMBER OF STORIES: 1.5 FOUNDATION: CON. BLOCK EXT. WALL FABRIC: CLAPBOARD FENESTRATION: CASEMENT WINDOW 6 OVER 6 DOUBLE HUNG WINDOW RECTANGULAR OPENING PLAIN SURROUND SHUTTERS

ROOF TYPE: GABLE CHIMNEYS: PLAIN

PHOTO NEGATIVE FILE # 485/6-12

IN CENTER

W/ ASPHALT SHINGLES

MAP <INDICATE NORTH>



ADDITIONAL ARCHITECTURAL DESCRIPTION:

ORIGINALLY A BARN FOR 28.93.02, IT WAS CONVERTED TO A 2 CAR GARAGE IN THE 1940'S BY WILLARD APPLEGATE. SUBSEQUENTLY CONVERTED TO A RESIDENCE IN 1953 BY MR. AND MRS. STARR NORTHROP.

SMALL LOT 60-100" FRM LOT LINE LANDSCAPING

SURROUNDING ENVIRONMENT: SCATTERED BLDGS. AGRICULTURAL VIEWED FROM CANAL

SIGNIFICANCE:

ARCHITECTURAL SIGNIFICANCE: NOTABLE

VERNACULAR OUTBUILDING UNIQUE IN PORT MERCER AND LAONG THIS SECTION OF THE CANAL.

.

DRIGINAL USE: OUT BLDG ZONING: RES. LIGHT

PRESENT USE: RES. LIGHT

REGISTER ELIGIBILITY: PART OF DIST.

THREATS TO SITE:

COMMENTS:

REFERENCES:

RECORDED BY: STEVEN BAUER & DAVID GIBSON DATE: 1979 - 1980 ORGANIZATION: DELAWARE & RARITAN CANAL COMMISSION

DATE: 2/28/83 Form DPF- 099 DEPARTMENT OF ENVIRONMENTAL PROTECTION 7/78 OFFICE OF HISTORIC PRESERVATION GRANTS-IN-AID PROJECT 11:30 AM TIME: **TELEPHONE REPORTS** . CALL 🔯 TO; 🗆 FROM (NAME): (201) 545-1 Charles SUBJECT, PROJECT. ETC 300 ext 24 hs Quekenbridge Rd. 4263 3. DETAILS OF DISCUSSION Room as The St- A.D. Crater House, the building is within the Post Marcan H.D.

Johnow purchased from Northing.

NAME OF PERSON PLACING/RECEIVING CALL TITLE

PROJECT NUMBER

PLEASE INFORM THIS OFFICE IF THE ABOVE INFORMATION IS INCORRECT

2/28/83 Form DPF-099 DATE: DEPARTMENT OF ENVIRONMENTAL PROTECTION 7/78 OFFICE OF HISTORIC PRESERVATION GRANTS-IN-AID PROJECT 11:30 AM TIME: TELEPHONE REPORTS CALL TO; C FROM (NAME): (201) 545-1 Nes 500 2. SUBJECT. PROJECT. ETC. ext 2466 Quehenbridge Rd. 4263 3. DETAILS OF DISCUSSION Roomed as The She A.D. Ceater House the building is within the Post Marcan H.D. ever purchased from Northup.

	COMMON NAME, NORTHOOD NOUSE
	COMMON NAME: NORTHROP HOUSE MILE 28.93. 2 BLOCK DOD7 LOT DOD20
CATION. 4203 BUAKERDRIDGE RUND	HILE 20.93. 2 BLUCK UUUT LUT UUU2U
UNICIPALITY/COUNTY: PORT MERCER. W	. WINDSOR TWP MERCER CO.
	UTM REFERENCES:
WNER ADDRESS: NORTHROP, MARGARET W	ZONE/NORTHING/EASTING
4263 QUAKERBRIDGE ROAL	D. PRINCETON
ESCRIPTION	
STRUCTURES PRESENT: SINGLE FAMILY HOUS	SE W/ OUT BUILDINGS GARAGE
CONSTRUCTION DATE: C. 1860	SOURCE OF DATE: MAPS
RCHITECT: UNKNOWN	BUILDER: UNKNOWN
STYLE: VERNACULAR	FORM/PLAN TYPE: 4 BAY X 3 BAY
	IRREGULAR MASS
GREEK REVIVAL	
GREEK REVIVAL	L SHAPED PLAN
GREEK REVIVAL	L SHAPED PLAN SIDE HALL

FOUNDATION: STUCCO VENEER EXT. WALL FABRIC: CLAPBOARD FENESTRATION: 6 OVER 6 PLAIN SURROUND HIP ROOF TYPE:

PLAIN

DOUBLE HUNG WINDOW RECTANGULAR OPENING FREIZE WINDOW W/ DENTILED CORNICE W/ ASPHALT SHINGLES IN CENTER

PHOTO

CHIMNEYS:

NEGATIVE FILE # 48816-20

MAP

<INDICATE NORTH>



ADDITIONAL ARCHITECTURAL DESCRIPTION:

GREEK REVIVAL STYLED PORCH HAS SQUARE POSTS SUPPORTING AN ENTABLA-TURE WITH DENTILED CORNICE. ENTRANCE CONSISTS OF A SINGLE DOOR. FLANKED BY PILASTERS AND SIDELIGHTS. LARGE TRANSOM BAR AND 5 PANE TRANSOM. THE THIRD FLOOR FREIZE WINDOWS HAVE A MOLDED WOOD BELT COURSE AT THE SILL LINE AND A DENTILED CORNICE AT THE LINTEL LINE. PORCH TO THE RIGHT OF THE HOUSE WAS ENCLOSED IN 1940 WHEN THE HOUSE WAS RENOVATED.

SMALL LOT 10-30" FROM LOT LINE LANDSCAPING

SURROUNDING ENVIRONMENT: SCATTERED BLDGS. AGRICULTURAL VIEWED FROM CANAL

SIGNIFICANCE:

ARCHITECTURAL SIGNIFICANCE: OUTSTANDING

EXCELLENT EXAMPLE OF A VERNACULAR 3 BAY SIDE HALL HOUSE WITH GREEK REVIVAL DETAILING ON PORCH, ENTRANCE AND CORNICE. THIS TYPE OF VERNCULAR ADAPTATION OF HIGH STYLE ARCHITECTURE IS UNIQUE ALONG THIS PART OF THE CANAL. ORIGINAL INTEGRITY HAS REMAINED UNCOMPROMISED. ADDS GREATLY TO THE 19TH CENTURY AMBIANCE OF THE AREA.

HISTORICAL SIGNIFICANCE: SIGNIFICANT

BUILT BY JOHN A. D. CRATER, A LOCAL MERCHANT AND ENTREPRENUER WHO OPERATED THE GENERAL STORE (NOW DESTROYED), PUBLIC HOUSE (28.93.03) AND COAL YARDS ON THE SITE OF 28.93.06

ORIGINAL USE: RES. LIGHT ZONING: RES. LIGHT PRESENT USE: RES. LIGHT

REGISTER ELIGIBILITY: PART OF DIST.

THREATS TO SITE:

COMMENTS:

REFERENCES: LAKE & BEERS MAP OF PHILADELPHIA & TRENTON - 1860 EVERTS & STEWART ATLAS-OF MERCER CO. - 1875

RECORDED BY: STEVEN BAUER & DAVID GIBSON DATE: 1979 - 1980 ORGANIZATION: DELAWARE & RARITAN CANAL COMMISSION

AISTORIC NAME: OLD INN	COMMON NAME: POWERS HOUSE
OCATION: 4271 QUAKERBRIDGE ROAD	MILE 28.93. 3 BLOCK 0007 LOT 00057
UNICIPALITY/COUNTY: PORT MERCER.	W. WINDSOR TWP., MERCER CO.
JSGS QUAD: PRINCETON	UTH REFERENCES:
WNER/ADDRESS: POWERS, JOSEPH P	ZONE/NORTHING/EASTING
4271 QUAKERBRIDGE RO	AD, PRINCETON
	** **** **** **** *********************
ESCRIPTION	
	USE
TRUCTURES PRESENT: SINGLE FAMILY HO	USE SOURCE OF DATE: MAPS
TRUCTURES PRESENT:SINGLE FAMILY HO CONSTRUCTION DATE: C. 1850	
TRUCTURES PRESENT:SINGLE FAMILY HO ONSTRUCTION DATE: C. 1850 RCHITECT: UNKNOWN	SOURCE OF DATE: MAPS Builder: Unknown
TRUCTURES PRESENT:SINGLE FAMILY HO ONSTRUCTION DATE: C. 1850 RCHITECT: UNKNOWN	SOURCE OF DATE: MAPS Builder: Unknown Form/plan type: 5 bay x 4 bay
TRUCTURES PRESENT:SINGLE FAMILY HO ONSTRUCTION DATE: C. 1850 RCHITECT: UNKNOWN	SOURCE OF DATE: MAPS BUILDER: UNKNOWN FORM/PLAN TYPE: 5 BAY X 4 BAY IRREGULAR MASS
DESCRIPTION STRUCTURES PRESENT:SINGLE FAMILY HO CONSTRUCTION DATE: C. 1850 ARCHITECT: UNKNOWN STYLE: 19 CENT. VERNACULAR	SOURCE OF DATE: MAPS Builder: Unknown Form/plan type: 5 bay x 4 bay

NUMBER OF STORIES: 2.0 FOUNDATION: STUCCO VENEER EXT. WALL FABRIC: CLAPBOARD FENESTRATION: 6 OVER 6 PLAIN SURROUND ROOF TYPE: GABLE CHIMNEYS: PLAIN

DOUBLE HUNG WINDOW SHUTTERS W/ ASPHALT SHINGLES IN CENTER

RECTANGULAR OPENING

PHOTO NEGATIVE FILE # 48516-23



ADDITIONAL ARCHITECTURAL DESCRIPTION:

HOUSE APPEARS TO HAVE BEEN CONSTRUCTED IN TWO SECTIONS AS EVIDENCED BY ROOF LINE AND GABLE POSITIONS, ALTHOUGH IT IS IMPOSSIBLE TO ASCERTAIN WHICH SECTION WAS BUILT FIRST. IT IS GENERALLY FELT THAT THE RIGHT SECTION IS OLDER. THE ENTRANCE WITH ITS PILASTERS AND BROKEN PEDIMENT HAS A NEO-COLONIAL FEEL AND PROBABLY DATES FROM THE 1930'S. AN OLD PHOTO OF THE DRAWBRIDGE SHOWS THIS STRUCTURE WITH A SIMPLE WOOD PORCH.

MAP <INDICATE NORTH>

LARGE LOT 30-60" FROM LOT LINE RETAINING WALLS

SURROUNDING ENVIRONMENT: SCATTERED BLDGS. AGRICULTURAL ACROSS ROAD TO CANAL VIEWED FROM CANAL

SIGNIFICANCE:

ARCHITECTURAL SIGNIFICANCE: NOTABLE

GOOD EXAMPLE OF AN EARLY VERNACULAR STRUCTURE COMMON ALONG THE CANAL. POSITIONS OF GABLES IS UNIQUE TO PORT MERCER AND RARE ALONG CANAL. ORIGINAL INTEGRITY BASICALLY UNCOMPROMISED BY LATER ALTERATIONS. ADDS TO THE 19TH CENTURY AMBIANCE OF THE AREA.

HISTORICAL SIGNIFICANCE: SIGNIFICANT

KNOWN AS THE "OLD INN" JOHN A.D. CRATER CONSTRUCTED A PUBLIC HOUSE ON THIS SITE IN.1850. THE RIGHT SECTION CONTAINED A PARLOR IN THE 1ST FLOOR AND A DANCING ROOM ON THE 2ND. LEFT SECTION HAD A KEEPING ROOM AND KITCHEN WITH SEVERAL BEDROOMS ON THE 2ND FLOOR. PROBABLY THE INN WAS USED BY BARGEMEN AND CANAL BOAT PASSENGERS.

ORIGINAL USE: RES. LIGHT

PRESENT USE: RES. LIGHT

REGISTER ELIGIBILITY: PART OF DIST.

THREATS TO SITE:

COMMENTS:

REFERENCES: LAKE & BEERS MAP OF PHILADELPHIA & TRENTON - 1860 EVERTS & STEWART ATLAS OF MERCER CO. - 1875

RECORDED BY: STEVEN BAUER & DAVID GIBSON DATE: 1979 - 1980 ORGANIZATION: DELAWARE & RARITAN CANAL COMMISSION

HISTORIC NAME:	COMMON NAME:
CATION: 4273 PORT MERCER ROAD	MILE 28.93. 4 BLOCK 0007 LOT 00063
MUNICIPALITY/COUNTY: PORT MERCER.	W. WINDSOR TWP., MERCER CO.
USGS QUAD: PRINCETON	UTM REFERENCES:
DWNER/ADDRESS: UHL, HARRISON J, JR 4277 PORT MERCER ROA	ZONE/NORTHING/EASTING D
DESCRIPTION	
STRUCTURES PRESENT: SINGLE FAMILY HO	USE
CONSTRUCTION DATE: C. 1860	SOURCE OF DATE: MAPS
ARCHITECT: UNKNOWN	BUILDER: UNKNOWN
STYLE: 19 CENT. VERNACULAR	FORM/PLAN TYPE: 4 BAY X 2 BAY SYMMETRICAL MASS
	RECTANGULAR PLAN
	BETWEEN 1000 & 2000

NUMBER OF STORIES: 2.D FOUNDATION: STONE EXT. WALL FABRIC: CLAPBOARD FENESTRATION: 6 OVER 6 PLAIN SURROUND ROOF TYPE: GABLE CHIMNEYS: PLAIN

DOUBLE HUNG WINDOW SHUTTERS W/ ASPHALT SHINGLES BOTH SIDES INTERIOR

MAP

RECTANGULAR OPENING

<INDICATE NORTH>

MIMNEVS

PHOTO NEGATIVE FILE # 48516-10



ADDITIONAL ARCHITECTURAL DESCRIPTION:

PORCH, WHICH HAS CHAMPHERED POSTS AND SIMPLE CORNICE AND BALUSTRADE, DOES NOT APPEAR TO BE ORIGINAL TO THE HOUSE. ITS AGE CANNOT BE DETERMINED ALTHOUGH THE ROOF IS NEW. TWO SQUARE ATTIC WINDOWS ARE IN THE GABLE END. A SMALL ADDITION, c. 1900, WAS BUILT ON THE REAR. CONSTRUCTED OF BRACED TIMBER, FRAME MORTISED AND TENDONED, WITH BRICK FILLED WALLS AND LIME PLASTER INTERIOR WALLS. ORIGINALLY THIS WAS A TWO FAMILY HOUSE. WHEN IT WAS CONVERTED IS NOT KNOWN.

LARGE LOT 0-10" FROM LOT LINE

SURROUNDING ENVIRONMENT: SCATTERED BLDGS. AGRICULTURAL ACROSS ROAD TO CANAL VIEWED FROM CANAL

SIGNIFICANCE:

ARCHITECTURAL SIGNIFICANCE: NOTABLE

EXAMPLE OF A VERNACULAR 4 BAY 2 ROOM WIDE HOUSE. ORIGINAL INTEGRITY IS UNCOMPROMISED BY LATER ALTERATIONS. ADDS TO THE 19TH CENTURY AMBIANCE OF THE AREA.

DRIGINAL USE: RES. LIGHT ZONING: RES. LIGHT PRESENT USE: RES. LIGHT

REGISTER ELIGIBILITY: PART OF DIST.

THREATS TO SITE:

COMMENTS:

REFERENCES: LAKE & BEERS MAP OF PHILADELPHIA & TRENTON - 1860 EVERTS & STEWART ATLAS OF MERCER CO. - 1875

RECORDED BY: STEVEN BAUER & DAVID GIBSON DATE: 1979 - 1980 ORGANIZATION: DELAWARE & RARITAN CANAL COMMISSION

TIGOR LAND LOTT TRANSPORT

NEW JERSEY OFFICE OF HISTORIC PRESERVATION HISTORIC SITES INVENTORY # INDIVIDUAL STRUCTURE SURVEY FORM COMMON NAME: HISTORIC NAME: EVAN COOK HOUSE CATION: 4275 PORT MERCER ROAD MILE 28.93. 5 BLOCK DOO7 LOT DOO64 MUNICIPALITY/COUNTY: PORT MERCER, W. WINDSOR TWP.. MERCER CO. UTM REFERENCES: USGS QUAD: PRINCETON OWNEP /ADDRESS: UHL, HARRISON J. JR ZONE/NORTHING/EASTING 4277 PORT MERCER ROAD -----------------DESCRIPTION STRUCTURES PRESENT:SINGLE FAMILY HOUSE W/ OUT BUILDINGS GARAGE SHED CONSTRUCTION DATE: C. 1860 SOURCE OF DATE: MAPS ARCHITECT: UNKNOWN BUILDER: UNKNOWN STYLE: 19 CENT. VERNACULAR FORM/PLAN TYPE: 4 BAY X 1 BAY ASYMMETRICAL MASS RECTANGULAR PLAN BETWEEN 1000 & 2000 NUMBER OF STORIES: 2.0

FOUNDATION: STONE EXT. WALL FABRIC: CLAPBOARD FENESTRATION: 6 OVER 6 PLAIN SURROUND ROOF TYPE: GABLE CHIMNEYS: PLAIN

PHOTO NEGATIVE FILE # 48516-5

DOUBLE HUNG WINDOW RECTANGULAR OPENING SHUTTERS W/ ASPHALT SHINGLES IN CENTER

MAP SINDICATE NORTH>



ADDITIONAL ARCHITECTURAL DESCRIPTION:

HOUSE CONSTRUCTION IN TWO SECTIONS AS EVIDENCED BY THE TWO WIDTHS IN SIDING AND IN WINDOW SIZE. THE SECTION TO THE LEFT APPEARS TO BE OLDER AS THE CLAPBOARDS ARE NARROWER, THE WINDOWS ARE SMALLER AND THE ENTRANCE IS LOCATED IN THIS SECTION. HOWEVER THE EXACT DATE OF EITHER SECTION IS NOT KNOWN. PORCH, WHICH HAS SQUARE POSTS AND SIMPLE CORNICE AND BALUSTRADE, DOES NOT APPEAR TO BE ORIGINAL TO THE HOUSE. ITS AGE CANNOT BE DETERMINED ALTHOUGH THE ROOF IS NEW. TWO SQUARE ATTIC WINDOWS ARE IN THE GABLE END. A SMALL ADDITION, c.1900, WAS BUILT ON THE REAR. CONSTRUCTED OF BRACED TIMBER, FRAME MORTISED

SMALL LOT 10-30" FROM LOT LINE

SURROUNDING ENVIRONMENT: SCATTERED BLDGS. AGRICULTURAL ACROSS ROAD TO CANAL VIEWED FROM CANAL

SIGNIFICANCE:

ARCHITECTURAL SIGNIFICANCE: NOTABLE

EXAMPLE OF A VERNACULAR 4 BAY 2 ROOM WIDE HOUSE. ORIGINAL INTEGRITY IS UNCOMPROMISED BY LATER ALTERATIONS. ADDS TO THE 19TH CENTURY AMBIANCE OF THE AREA.

ORIGINAL USE: RES. LIGHT ZONING: RES. LIGHT PRESENT USE: RES. LIGHT

REGISTER ELIGIBILITY: PART OF DIST.

THREATS TO SITE:

COMMENTS:

ORIGINALLY THIS WAS A TWO FAMILY HOUSE. WHEN IT WAS CONVERTED IS NOT KNOWN.

REFERENCES: LAKE & BEERS MAP OF PHILADELPHIA & TRENTON - 1860 EVERTS & STEWART ATLAS OF MERCER CO. - 1875

RECORDED BY: STEVEN BAUER & DAVID GIBSON DATE: 1979 - 1980 ORGANIZATION: DELAWARE & RARITAN CANAL COMMISSION

NEW JERSEY OFFICE OF HISTORIC PRESERVATION HISTORIC SITES INVENTORY # INDIVIDUAL STRUCTURE SURVEY FORM HISTORIC NAME: COMMON NAME: UHL HOUSE CATION: 4277 PORT MERCER ROAD MILE 28.93. 6 BLOCK 0007 LOT 00019 MUNICIPALITY/COUNTY: PORT MERCER, W. WINDSOR TWP., MERCER CO. USGS QUAD: PRINCETON UTM REFERENCES: UWNER/ADDRESS: UHL, HARRISON J. JR ZONE/NORTHING/EASTING 4277 PORT MERCER ROAD DESCRIPTION STRUCTURES PRESENT: SINGLE FAMILY HOUSE SOURCE OF DATE: TOWN HALL CONSTRUCTIION DATE: 1963 ARCHITECT: HARRISON J UHL, JR BUILDER: UNKNOWN STYLE: INTERNATIONAL FORM/PLAN TYPE: FOUNDATION: EXT. WALL FABRIC: FENESTRATION: ROOF TYPE:

PHOTO NEGATIVE FILE # 48516-2

CHIMNEYS:

MAP <INDICATE NORTH>



ADDITIONAL ARCHITECTURAL DESCRIPTION:

A THE REAL PROPERTY AND A DESCRIPTION OF THE AREA AND THE PARTY AND THE AREA AND THE AREA

SURROUNDING ENVIRONMENT: SCATTERED BLDGS. ADJOINING CANAL

WOODLAND VIEWED FROM CANAL

SIGNIFICANCE:

ORIGINAL USE: RES. LIGHT ZONING: RES. LIGHT PRESENT USE: RES. LIGHT

REGISTER ELIGIBILITY: POSSIBLE

THREATS TO SITE:

COMMENTS:

DESIGNED BY HARRISON J UHL, JR., PARTNER IN THE PRINCETON BASED ARCHITECTURAL FIRM CUH2A, ONE OF THE LARGER NEW JERSEY ARCHITECTURAL FIRMS.

REFERENCES:

RECORDED BY: STEVEN BAUER & DAVID GIBSON DATE: 1979 - 1980 ORGANIZATION: DELAWARE & RARITAN CANAL COMMISSION

FHR-4-300 (11-78)

United States Department of the Interior Heritage Conservation and Recreation Service

National Register of Historic Places Inventory—Nomination Form

214 2 T. T.

See Instructions in How to Complete National Register Forms Type all entries—complete applicable sections

1. Name

historic Princeton Basin Section -- D & R Canal Historic District

and/or common

2.	Locat	ion	×11			
stree	t & number	Alexander R	oad at D & R (Canal		not for publication
city,	town	Princeton	_ <u>x_vi</u>	cinity of	congressional district	
state	New Jers	ey	code	county		code
3.	Classi	fication				
	district building(s) structure site Pu	wnership X public X private both blic Acquisition in process being considered	Accessibl	upied in progress le estricted	Present Use agriculture commercial educational entertainment government industrial military	museum park private residence religious scientific transportation other:
4.	Owner	r of Prop	perty			
name	Multipl	e see atta	ched list			
stree	t & number				-	
city, t	town Prin	ceton Basin		cinity of	state	New Jersey
5.	Locati	ion of Le	gal Des	criptic	n	
court	house, registry	of deeds, etc.				
	t & number					
city, 1	town West	t Windsor Tow	nship	1	state	New Jersey
6.	and the second		n in Exis	sting §	Surveys	
title	NJHSI D	& R Canal		has this prop	erty been determined e	legible? <u>x</u> yes m
date	1979-1981				federalX sta	te county loca
	sitory for survey	records NJ 0	ffice of Cultu	ral and En	vironmental Servic	
			-			

city, town	109 West	State St.,	Irenton	
------------	----------	------------	---------	--

state NJ 08625

DESCRIPTION

The Princeton Basin section of the D & R Canal historic district is a section of land lying on both sides of the Delaware and Raritan Canal and Stony Brook, which are parallel and close together. The twelve structures in the district are clustered at the intersection of Alexander Road and the canal and brook. All of the structures are residential and the density is quite low. Built as a direct result of the construction of the canal, Princeton Basin served as the headquarters of the canal company and with two loading basins became a commercial center for the surrounding countryside. When the canal ceased operation the town's prosperity failed and activity ceased. The area has been spared much 20th century development, isolated as it is from the 20th century transportation patterns. After the canal ceased operation, most of the canal and railroad related activities as well as the small businesses located at the basin were abandoned and subsequently demolished. As a result there is great potential for archeological research.

The district can be broken into two distinct sections: a portion lying to the east of the canal along Canal Road and a portion lying to the west of Stony Brook on old Alexander Street. The appearance of community in the eastern section, which includes five houses, is strengthened because the houses address the street in a similar fashion. For the most part, they are situated on 50' to 100' wide lots and face the street in a uniform way with set backs from 10' to 30'. The well-maintained lawns are defined by modest fences and hedges or other landscape features.

The style of the buildings reflects the rural vernacular character of the

area and none can be classified under any specific stylistic labels. Due to the rural and vernacular nature of the structures, most dates and building activities are based on mapping information rather than on visual association with prevalent styles in American architecture.

we us

Two of the five houses are mid 20th century, the Mulock house (31.10.01) and the Taylor house (31.10.03). The others are 19th century and are varied in volume and shape. The oldest structure still standing is probably the Railroad Hotel (31.10.06) located on the corner of Alexander Street and Canal Road, dating from between 1839 and 1849. It is a 5 bay 3 story structure, The remaining two-old structures were probably constructed between 1849 and 1860. The Scott Berrien house (31.10.05) has 4 bays and is two stories tall with a raised basement. The other structure, the Ed Ryan house (31.10.02) is slightly larger, being 5 bays and two stories tall.

The western portion of the district, along Alexander Street, includes seven houses. Here, too, the appearance of community is evident because the houses all relate to the street in a similar fashion. They are all situated on lots 45' to 60' wide and face the street in a uniform way with setbacks of 30'.

The style of these buildings, like that of the eastern section, reflects the rural vernacular character of the area. Only two can be classified under a specific labes, Greek Revival and Italianate. As in the eastern section, dates were based on map information.

All but one (31.40.05) of the seven buildings are three bay, side hall, two story tall buildings. 31.40.05 is two bays wide. All but 31.40.05 pre-date the Everts and Stewart Map of 1875. The oldest structure standing on its original site appears to be the CommodoreStockton Building (31.40.02), c. 1849.

abille source.

The original Scott Berrien house (31.40.01), although built in the 1830's, was moved to its present site in 1974 from its original location closer to Princeton's center on Alexander Street. Two of the remaining structures, the M. Voorhees house (31.40.04) and the I Stockton house (31.40.07) were probably constructed between 1849 and 1860 and the other two, the W. Black house (31.40.03) and the N. Stout house (31.40.06) were built between 1860 and 1875.

The original Scott Berrien house (31.40.01) is in the Greek Revival style and has a one bay porch with doric order posts and entablature. The entablature of the house itself has frieze windows and a dentiled cornice. The Italianate influences can be seen in the M. Voorhees house (31.40.04) with its bracketed porch and main cornice.

3110.07 10.03.

Intrusions within the area consist of two small 20th century houses on the east bank and a residential/commercial structure on the west bank. The two newer buildings are not in scale with the district, as they are one and one half stories tall, but neither do they detract from the district.

The remaining acreage of the district, lying between Alexander Street and the Conrail Railroad tracks constitutes an archeological survey. The area on the strip of land between the canal and Stony Brook was the original commercial center of the area. Besides a canal basin, there was a general store, a lumber company, sash and blind factory, and coal yards. The area of land between Alexander Street and the railroad tracks contains remnants of the Camden and Amboy right-of-way. Formerly located on the east bank of the canal were the canal superintendent's house, the bridgetender's house, a railroad station, another basin with several structures around it and another coal yard.

Junionan plice no bason J Filapolle

The district is distinguished from the surrounding areas as it is a builtup section in the middle of open farmland and fields. There is commercial activity along Alexander Street towards Princeton beginning with a new restaurant just beyond the western border of the district.

Account real and the state and another the 100 measure, and all a formation of another the second of the second

SIGNIFICANCE

The Princeton Basin historic district is a direct result of the construction of the Delaware and Raritan Canal. This was primarily a rural, sparcely populated area in the 18th and early 19th centuries, consisting of several farms. The completion of the canal in 1834, however, and the location of two loading basins at this point, provided the farmers of the surrounding countryside and the nearby community of Princeton with a vital link to other cities. In addition to serving as a commercial center, Princeton Basin was the headquarters of the Canal Company. As activity along the canal grew, the town prospered and declined as the canal faded. Princeton Basin, although a ghost of its former bustling self, is nonetheless a collection of 19th century buildings which give testament to the economic power of the canal. Additionally the area is rich in archeological remains.

HISTORY

The history of Princeton Basin is intimately tied to the history of the Delaware and Raritan Canal. It served as the commercial focus on the canal for the town of Princeton and the surrounding farms. Prosperity surged at Princeton Basin as the canal brought logs for the sawmills, grain for the grist mills, and coal for the fireplaces of Princeton; taking away farm produce and locally manufactured products. But as the canal faded into oblivion when it was faced with the cheaper and faster railroads, the Basin's prosperity also faded. The old store closed, the factories were reduced to rubble from neglect and one of the two basins was filled. Today Princeton Basin is but a ghost of its former commercial self. All that remains are the houses built along the canal and one of the two canal basins that gave the area its name.

Settlement of Princeton Basin began in the early 1830's when the Delaware and Raritan Canal was being constructed. In fact, Princeton Basin became the headquarters of the Canal Company. A house and office were constructed there for the superintendent of the canal, along with a house and a station for the bridgetender. In addition, the short lived (1839-1865) Camden and Amboy Railroad, built by the same company that built the canal, and operating on tracks which were on the east bank of the canal, had a railroad depot at the basin as well as an agent's house, a turnout from the main right-of-way, and a water tank and reservoir.

With all this concentrated canal and railroad activity the surrounding area quickly began to prosper. Probably one of the earliest structures was the general store built and operated by Scott Berrien. Located on Alexander Street between the canal and Stony Brook, it was demolished in the 1930's. Besides being proprietor of the general store, Berrien also dealt in coal, feed, wood, agricultural products, mason's supplies, owned a hay press and acted at times as freight collector for the canal. His store became the gathering place for the townsmen as well as the bargemen, canal boat tenders, and mule drivers.

Berrien was a descendent of a Huguenot family that settled near Rocky Hill, whose family house was rented by George Washington as his headquarters during his visit to the Continental Congress in Princeton in 1785.

The Railroad Hotel, later known as the Union Hotel, was probably constructed between 1839 and 1849. It became the pulse of the canal and offered overnight accomodations for the mule tenders and canal boat tenders as well as any passenger who might have been travelling down the canal. Originally managed by Mr. Skillman prior to the Civil War, by 1880 John R. Corliss operated the hotel. Subsequently it was managed by Pat Degnan, a Mr. Carroll, and John J. O'Kane. But it too faded into oblivion when the canal stopped and is now a private residence.

As the canal prospered so did the Basin. In 1865 John Wyckoff had a large warehouse for hay, wood, and produce, and three years later John W. Fielder and nine other men started the New Jersey Iron Clad Roofing, Paint and Mastic Company. Fielder also owned the Princeton Lumber and Improvement Company and handled coal, lumber, building materials and fertilizer. Wood and textiles were seasoned and preserved from mold and decay by the Robbin Wood PReserving Company of New Jersey. Doors, sashes, and blinds were sold by Aaron L and S. G. Green, coal by I. Balar and Company, and Updyke and Seger, lumber and coal by A. B. Tomlinson, and groceries and dry goods by William T. Anderson. Refreshments and convivial companionship were available at the popular Billy Lynch's Bottle Shop.

While this commercial activity was taking place, the Basin became home to

several families. The oldest dwellings were probably the Commodore Stockton building (31.10.02) and the M. Voorhees house (31.10.04) on the east bank of the canal and the Scott Berrien house (31.40.02) and the Ed Ryan house (31.40.04) on the west bank. All appear on the Anderson Map of 1854. By 1875 three more houses had been constructed, the W. Black house (31.40.03), the N. Stout house (31.40.05) and the I. Stockton house (31.40.07). By 1860 Trinity Church of Princeton had established a chapel on the western section between old Alexander Street and the new short cut. For years it served as a place of worship and as a school. In 1934 the frame building was taken down and shipped in sections to Camp Nejecho (New Jersey Episcopal Chlor) on the Metedecong River in Ocean County where it is used as a recreation and chapel.

But all this activity slowly came to a standstill. With continuing losses the Pennsylvania Railroad ceased open tion of the canal in 1932 and one by one the industries left. The factories have all been torn down as has Scott Berrien's store. The railroad and canal structures are also gone. Only eleven houses and the old Railroad Hotel remain to remind us of the commercial center known as Princeton Basin.

9. Major Bibliographical References

See attached sheet

10. Geogra	phical Data			
Acreage of nominated pro Quadrangle name Pri UMT References	nceton	; ;		Quadrangle scale 1:24000
Zone Easting	Northing	+ B		
cL_ LL_L		DL		ليبابلنا ليبل
		- F [_ H [_		
Verbal boundary descr See attache		un -	h	
List all states and cour	nties for properties over	lapping state	or county	boundaries
state	code	county		code
state	code	county		code
11. Form P	repared By			
name/title David Gib	son and Steven Bauer			
organization Delaware	e and Raritan Canal (Commission	date	1 Nov 80
street & number 25	Calhoun St.		telepho	609-292-2101
tre	nton		state	NJ
and the second state of th	listoric Pres	ervatio	n Off	icer Certification
The evaluated significance	e of this property within the	state is:		
As the designated State Hi 665), I hereby nominate thi	istoric Preservation Officer	for the National the National Reg	ister and c	eservation Act of 1966 (Public Law 89- ertify that it has been evaluated and Recreation Service.
State Historic Preservation	Officer signature			
title				date

title	date
For HCRS use only	
	date
Keeper of the National Register	vlate
Chief of Registration	お 「 「 こう

VERBAL BOUNDARY DESCRIPTION

The Princeton Basin section of the Delaware and Raritan Canal Historic District begins at the junction of the canal and the western property line of block 5-7 lot 4. Proceeding southwest along this property line the southern boundary of the district border turns and follows the rear property lines of lots 2, 4, 5, 6, and 7 in a northeasterly direction across Alexander Street. Continuing in a straight line parallel to the canal, the southern border terminates at the Conrail right-of-way between Princeton and Princeton Junction. The district border follows the eastern edge of this right-of-way until it intersects with the canal. From that point the southern boundary of the district follows the property line between state and provate lands.

The northern boundary of this section of the canal district begins opposite to where the southern boundary jogged south. The northern boundary turns northwest and proceeds to Stony Brook. At the intersection with the brook, the district turns and follows the centerline of Stony Brook northeast stopping 170 feet south of Alexander Street. At this point the boundary heads northwest and runs parallel to Alexander Street. This line becomes the southern property line of block J205 lots 53 and 54. At the western property line of lot 54 the district boundary turns and heads in a northward direction to Alexander Street. At Alexander Street the boundary turns and heads northwest along the southern property line of lot 46. The boundary follows the southern, western, and northern property linesof lots 46 and the western property line of lots 43, 58, 42, and 41. This boundary then continues in a straight line to the point where the line intersects the southern with Alexander Street. The boundary then proceeds southward along Alexander Street to the property line of block 5=17 lot 34 intersects the road. The district boundary then proceeds northeastward parallel to the Delaware and Raritan Canal to a point where the line intersects with the northern property line of the Conrail right-of-way. The boundary then turns southward along the northern property line of the right-of-way to the Stony Brook.

The district boundaries are drawn in order to include all items of historical, architectural, or archeological interest concerned with Princeton Basin.

The northern boundary is the railroad right-of-way and includes the right-of-way to protect the railroad bridges across the Delaware and Raritan Canal and Stony Brook. The eastern, southern, and western boundaries coincide with the property lines of the structures within the district. NEW JERSEY OFFICE OF HISTORIC PRESERVATION HISTORIC SITES INVENTORY # INDIVIDUAL STRUCTURE SURVEY FORM HISTORIC NAME: COMMON NAME: MULOCK HOUSE CATION : CANAL ROAD MILE 31.10. 1 BLOCK 0007 LOT 00034 MUNICIPALITY/COUNTY: PORT MERCER, LAWRENCE TWP., MERCER CO. USGS QUAD: PRINCETON UTM REFERENCES: OWNER/ADDRESS: MULOCK, ROGER D ZONE/NORTHING/EASTING PO BOX 375, PRINCETON -----DESCRIPTION STRUCTURES PRESENT: SINGLE FAMILY HOUSE CONSTRUCTIION DATE: 1949 SOURCE OF DATE: TOWN HALL ARCHITECT: UNKNOWN BUILDER: UNKNOWN STYLE: 20 CENT. DEVELOPER FORM/PLAN TYPE: FOUNDATION: EXT. WALL FABRIC: FENESTRATION: ROOF TYPE: CHIMNEYS:

PHOTO NEGATIVE FILE # 21989-7

MAP <INDICATE NORTH>



ADDITIONAL ARCHITECTURAL DESCRIPTION:

SURROUNDING ENVIRONMENT: SCATTERED BLDGS. AGRICULTURAL ACROSS ROAD TO CANAL VIEWED FROM CANAL

SIGNIFICANCE:

ORIGINAL USE: RES. LIGHT ZONING: RES. HEAVY PRESENT USE: RES. LIGHT

REGISTER ELIGIBILITY: NO

THREATS TO SITE:

COMMENTS:

REFERENCES:

NEW JERSEY OFFICE OF HISTORIC PRESERVATION HISTORIC SITES INVENTORY # INDIVIDUAL STRUCTURE SURVEY FORM HISTORIC NAME: E. RYAN HOUSE COMMON NAME: ALLSHOUSE HOUSE ATION: CANAL ROAD MILE 31.10. 2 BLOCK 0007 LOT 00024 MUNICIPALITY/COUNTY: PRINCETON BASIN, W. WINDSOR TWP., SOMERSET CO. UTM REFERENCES: USGS QUAD: PRINCETON DWNER/ADDRESS: ALLSHOUSE, HILGE F. ZONE/NORTHING/EASTING 7 STREET, BOX 187, FLAGTOWN, NJ -----DESCRIPTION STRUCTURES PRESENT: SINGLE FAMILY HOUSE CONSTRUCTION DATE: C. 1854 SOURCE OF DATE: MAPS BUILDER: UNKNOWN ARCHITECT: UNKNOWN STYLE: 19 CENT. VERNACULAR FORM/PLAN TYPE: 5 BAY X 1 BAY SYMMETRICAL MASS RECTANGULAR PLAN CENTER HALL BETWEEN 1000 & 2000

NUMBER OF STORIES: 2.0 FOUNDATION: STUCCO VENEER EXT. WALL FABRIC: ASPHALT SIDING FENESTRATION: 6 OVER 6 PLAIN SURROUND ROOF TYPE: GABLE

CHIMNEYS:

DOUBLE HUNG WINDOW W/ PROJ. MOLDED CAP W/ ASPHALT SHINGLES BOTH SIDES INTERIOR

RECTANGULAR OPENING

HOTO NEGATIVE FILE # 21989-18

PLAIN

MAP <INDICATE NORTH>



ADDITIONAL ARCHITECTURAL DESCRIPTION:

COLONIAL REVIVAL PORCH HAS ROUND COLUMNS WITH DORIC CAPITALS AND SIMPLE CORNICE.

SMALL LOT 10-30 FROM LOT LINE

SURROUNDING ENVIRONMENT: SCATTERED BLDGS. AGRICULTURAL ACROSS ROAD TO CANAL VIEWED FROM CANAL

SIGNIFICANCE:

ARCHITECTURAL SIGNIFICANCE: NOTABLE

FAIR EXAMPLE OF A 5 BAY CENTER HALL VERNACULAR STRUCTURE COMMON ALONG CANAL. BETTER EXAMPLES ALONG OTHER PORTIONS OF CANAL. INTEGRITY PARTIALLY COMPROMISED BY ALTERATIONS TO PORCH AND SIDING, NONETHELESS THE HOUSE DOES ADD TO THE 19TH CENTURY AMBIANCE OF THE AREA.

ORIGINAL USE: RES. LIGHT ZONING: RES. HEAVY PRESENT USE: RES. LIGHT

REGISTER ELIGIBILITY: PART OF DIST.

THREATS TO SITE:

COMMENTS:

REFERENCES: WM. ANDERSON MAP OF PRINCETON BASIN - 1854 LAKE & BEERS MAP OF PHILADELPHIA & TRENTON - 1860 EVERTS & STEWART ATLAS OF MERCER CO. - 1875

NEW JERSEY OFFICE OF HISTORIC PRESERVATION HISTORIC SITES INVENTORY # INDIVIDUAL STRUCTURE SURVEY FORM --------------------HISTORIC NAME: COMMON NAME: TAYLOR HOUSE CATION: CANAL ROAD MILE 31.10. 3 BLOCK 0007 LOT 00007 MUNICIPALITY/COUNTY: PRINCETON BASIN. W. WINDSOR THP., SOMERSET CO. UTH REFERENCES: USGS QUAD: PRINCETON ZONE/NORTHING/EASTING OWNER/ADDRESS: TAYLOR, BARBARA EMILY ALEXANDER ROAD, PRINCETON -----DESCRIPTION STRUCTURES PRESENT:SINGLE FAMILY HOUSE W/ OUT BUILDINGS GARAGE CONSTRUCTIION DATE: 1954 SOURCE OF DATE: TOWN HALL ARCHITECT: UNKNOWN BUILDER: UNKNOWN STYLE: 20 CENT. DEVELOPER FORM/PLAN TYPE: FOUNDATION: EXT. WALL FABRIC: FENESTRATION: **ROOF TYPE:**

PHOTO NEGATIVE FILE # 21989-19

CHIMNEYS:

MAP <INDICATE NORTH>



ADDITIONAL ARCHITECTURAL DESCRIPTION:

SURROUNDING ENVIRONMENT: SCATTERED BLDGS. AGRICULTURAL ACROSS ROAD TO CANAL VIEWED FROM CANAL

SIGNIFICANCE:

ORIGINAL USE: RES. LIGHT ZONING: RES. HEAVY PRESENT USE: RES. LIGHT

REGISTER ELIGIBILITY: NO

THREATS TO SITE:

COMMENTS:

REFERENCES:

HISTORIC NAME: SCOTT BERRIEN HOUSE	
CATION: CANAL ROAD	MILE 31.10. 5 BLOCK 0007 LOT 00005
UNICIPALITY/COUNTY: PRINCETON BASIN,	N NINDSOD THE CONSERSET CO
JSGS QUAD: PRINCETON	UTM REFERENCES:
DWNER/ADDRESS: ORCUTT, RONALD L	ZONE/NORTHING/EASTING
ALEXANDER ROAD, PRINCETO	
ESCRIPTION	
TRUCTURES PRESENT:SINGLE FAMILY HOUSE	W/ OUT BUILDINGS GARAGE
ONSTRUCTION DATE: C. 1854	SOURCE OF DATE: MAPS
RCHITECT: UNKNOWN	BUILDER: UNKNOWN
TYLE: 19 CENT. VERNACULAR	FORM/PLAN TYPE: 4 BAY X 2 BAY
	SYMMETRICAL MASS
	RECTANGULAR PLAN

NUMBER OF STOR			
FOUNDATION: ST	ONE ST	TUCCO VENEER	
EXT. WALL FABR	IC: ASPHALT SHINGLES		
FENESTRATION:	6 OVER 6	DOUBLE HUNG WINDOW	RECTANGULAR OPENING
	PLAIN SURROUND		
ROOF TYPE:	GABLE	W/ ASPHALT SHINGLES	
CHIMNEYS:	BOILER FLUE	IN CENTER	

PHOTO NEGATIVE FILE # 21989 - 21

MAP

<INDICATE NORTH>



ADDITIONAL ARCHITECTURAL DESCRIPTION: PORCH HAS SQUARE POSTS WHICH REST UPON A SOLID STUCCOED WALL.

SMALL LOT 0-10" FROM LOT LINE RETAINING WALLS

SURROUNDING ENVIRONMENT: SCATTERED BLDGS. AGRICULTURAL ACROSS ROAD TO CANAL VIEWED FROM CANAL

SIGNIFICANCE:

ARCHITECTURAL SIGNIFICANCE: NOTABLE

EXAMPLE OF A VERNACULAR 4 BAY 2 ROOM WIDE HOUSE. ORIGINAL INTEGRITY PARTIALLY COMPROMISED BY ALTERATIONS TO SIDING AND PORCH. NONETHELESS THE BUILDING ADDS TO THE 19TH CENTURY AMBIANCE OF THE AREA.

ORIGINAL USE: RES. LIGHT ZONING: RES. HEAVY

PRESENT USE: RES. LIGHT

REGISTER ELIGIBILITY: PART OF DIST.

THREATS TO SITE:

COMMENTS: HOUSE OWNED BY SCOTT BERRIEN, WHO BUILT AND OPERATED THE FIRST GENERAL STORE AT THE BASIN. HE ALSO OPERATED A HAY PRESS AND SERVED AS FREIGHT COLLECTOR FOR THE CANAL. THESE STRUCTURES, ALL LOCATED BETWEEN THE CANAL AND STONY BROOK WERE DEMOLISHED AFTER THE CANAL CEASED OPERATION. BERRIEN WAS A DESCENDENT OF A HUGUENOT FAMILY THAT SETTLED NEAR ROCKY HILL AND WHICH ENTERTAINED GEORGE WASHINGTON IN 1785. REFERENCES: WM. ANDERSON MAP OF PRINCETON BASIN - 1854 LAKE & BEERS MAP OF PHILADELPHIA & TRENTON - 186D EVERTS & STEWART ATLAS OF MERCER CO. - 1875

NEW JERSEY OFFICE OF HISTORIC PRESERVATION HISTORIC SITES INVENTORY # INDIVIDUAL STRUCTURE SURVEY FORM HISTORIC NAME: RAILROD HOTEL COMMON NAME: JENKINS HOUSE CATION: CANAL ROAD MILE 31.10. 6 BLOCK 0007 LOT 00001 MUNICIPALITY/COUNTY: PRINCETON BASIN. W. WINDSOR THP.. SOMERSET CO. USGS QUAD: PRINCETON UTM REFERENCES: OWNER/ADDRESS: JENKINS, DELLA M ZONE/NORTHING/EASTING ALEXANDER ROAD. PRINCETON DESCRIPTION STRUCTURES PRESENT: SINGLE FAMILY HOUSE CONSTRUCTION DATE: C. 1839 SOURCE OF DATE: BOOKS ARCHITECT: UNKNOWN BUILDER: UNKNOWN STYLE: 19 CENT. VERNACULAR FORM/PLAN TYPE: 5 BAY X 3 BAY SYMMETRICAL MASS RECTANGULAR PLAN CENTER HALL OVER 3000 SF NUMBER OF STORIES: 3.0

FOUNDATION: STONE EXT. WALL FABRIC: CLAPBOARD FENESTRATION: 6 OVER 6 PLAIN SURROUND W/ ASPHALT SHINGLES GABLE

DOUBLE HUNG WINDOW RECTANGULAR OPENING

ROOF TYPE: CHIMNEYS:

PLAIN

BOTH SIDES EXTERIOR

SINDICATE NORTH> MAP



ADDITIONAL ARCHITECTURAL DESCRIPTION:

FIRST FLOOR ON FRONT ELEVATION HAS BEEN ALTERED TO INCLUDE A CORNER DOOR . TWO PICTURE WINDOWS AND A SECOND ENTRANCE AT THE CENTER BAY. A MANSARD CANTILEVERED PORCH HAS BEEN PLACED AT THE FIRST FLOOR. WHEN THESE CHANGES WERE DONE IS NOT KNOWN. THERE IS A BALCONY AT THE CENTER BAY OF THE SECOND FLOOR. IT HAS TURNED BALUSTERS AND A SINGLE DOOR.

SMALL LOT 0-10' FROM LOT LINE RETAINING WALLS

SURROUNDING ENVIRONMENT: SCATTERED BLDGS. AGRICULTURAL ACROSS ROAD TO CANAL VIEWED FROM CANAL

SIGNIFICANCE:

ARCHITECTURAL SIGNIFICANCE: SIGNIFICANT

A GOOD EXAMPLE OF A VERNACULAR 5 BAY 2 ROOM CENTER HALL STRUCTURE. ALTHOUGH HEAVILY ALTERED ON THE FIRST FLOOR AND IN POOR CONDITION, THIS TYPE OF THREE STORY STRUCTURE IS EXTREMELY RARE. IT IS THE ONLY EXAMPLE OF A LARGE VERNACULAR STRUCTURE ALONG THIS SECTION OF THE CANAL. ORIGINAL INTEGRITY PARTIALLY COMPROMISED BY ALTERATIONS. ADDS TO THE 19TH CENTURY AMBIANCE OF THE AREA.

ORIGINAL USE: TAVERN/HOTEL ZONING: RES. HEAVY

PRESENT USE: RES. LIGHT

REGISTER ELIGIBILITY: PART OF DIST.

THREATS TO SITE:

COMMENTS:

REFERENCES: OTLEY & KEILY MAP OF MERCER CO. - 1849 WM. ANDERSON MAP OF PRINCETON BASIN - 1854 LAKE & BEERS MAP OF PHILADELPHIA & TRENTON - 1860 EVERTS & STEWART ATLAS OF MERCER CO. - 1875

	the second of the ball of the ball of the ball of the ball of the second of the second of the ball of
NEW JERSEY OFFICE OF HISTORIC PRESERVA INDIVIDUAL STRUCTURE SURVEY FORM	TION HISTORIC SITES INVENTORY #
HISTORIC NAME: SCOTT BERRIEN HOUSE LOCATION: 435 ALEXANDER STREET	
UNICIPALITY/COUNTY: PRINCETON BASIN, USGS QUAD: PRINCETON OWNER/ADDRESS: ROSEN, LAWRENCE 435 ALEXANDER STREET	PRINCETON TWP., MERCER CO. UTM REFERENCES: ZONE/NORTHING/EASTING
DESCRIPTION STRUCTURES PRESENT:SINGLE FAMILY HOUSE CONSTRUCTION DATE: C. 1830 ARCHITECT: UNKNOWN STYLE: GREEK REVIVAL	SOURCE OF DATE: VISUAL BUILDER: UNKNOWN FORM/PLAN TYPE: 3 BAY X 3 BAY SYMMETRICAL MASS L SHAPED PLAN SIDE HALL BETWEEN 1000 & 2000

FOUNDATION: CON			
EXT. WALL FABRI			
FENESTRATION:		DOUBLE HUNG WINDOW	RECTANGULAR OPENING
	PLAIN SURROUND		
ROOF TYPE:	GABLE	W/ DENTILED CORNICE	W/ ASPHALT SHINGLES
CHIMNEYS :	PLAIN	LEFT SIDE EXTERIOR	

PHOTO NEGATIVE FILE # 21989-24

<INDICATE NORTH>



ADDITIONAL ARCHITECTURAL DESCRIPTION:

PORCH HAS SQUARE POSTS SUPPORTING AN ENTABLATURE WITH TRI-PART ARCHITECTURE, FREIZE, DENTILE COURSE AND CORNICE. ENTRANCE CONSISTS OF A SINGLE DOOR, SIDELIGHTS AND A 5 PANE TRANSOM. THE TWO PILASTERS WHICH FLANK THE ENTRANCE CORRESPOND TO THE PORCH. THE ENTABLATURE'S FREIZE HAS THREE RECESSED PANELS WITH GREEK FRET MOTIFS, WITH A DENTILED CORNICE ABOVE. STRUCUTRE MOVED AND RESTORED TO PRESENT LOCATION IN 1976.

SMALL LOT 30-60' FROM LOT LINE

SURROUNDING ENVIRONMENT: SUBURBAN WOODLAND ACROSS ROAD TO CANAL VIEWED FROM CANAL

SIGNIFICANCE:

ARCHITECTURAL SIGNIFICANCE: OUTSTANDING

EXCELLENT EXAMPLE OF A 3 BAY SIDE HALL HOUSE WITH FINE GREEL REVIVAL DETAILING ON THE PORCH, ENTRANCE AND CORNICE. ONE OF THE BEST GREEK REVIVAL STRUCTURES ALONG THE CANAL. IN EXCELLENT CONDITION. ADDS GREATLY TO THE 19TH CENTURY AMBIANCE OF THE AREA.

ORIGINAL USE: RES. LIGHT ZONING: RES. LIGHT PRESENT USE: RES. LIGHT

REGISTER ELIGIBILITY: PART OF DIST.

THREATS TO SITE:

COMMENTS:

HOUSE WAS LIVED IN BY SCOTT BERRIEN WHEN HE RESIDED IN PRINCETON PROPER DURING THE MID 19 CENTURY. BERRIEN OWNED THE FIRST GENERAL STORE AT PRINCETON BASIN AS WELL AS A HAY PRESS AND SERVING AS FREIGHT COLLECTOR FOR THE D & R CANAL. THE STORE AND HAY PRESS WERE LOCATED BETWEEN THE CANAL AND STONY BROOK AND NO LONGER REMAIN. BERRIEN WAS A DESCENDENT OF A HUGUENOT FAMILY THAT SETTLED NEAR ROCKY HILL AND WHICH ENTERTAINED GEORGE WASHINGTON IN 1785.

REFERENCES:

NEW JERSEY OFFICE OF HISTORIC PRESERVATION HISTORIC SITES INVENTORY # INDIVIDUAL STRUCTURE SURVEY FORM HISTORIC NAME: COM STOCKTON BUILDING COMMON NAME: LOCATION: 425 ALEXANDER STREET MILE 31.40. 2 BLOCK 1205 LOT 00046 UNICIPALITY/COUNTY: PRINCETON BASIN, PRINCETON TWP., MERCER CO. USGS QUAD: PRINCETON UTM REFERENCES: OWNER/ADDRESS: MELTON, WILLIAM C ZONE/NORTHING/EASTING 425 BASIN STREET, PRINCETON ----------------------DESCRIPTION STRUCTURES PRESENT: SINGLE FAMILY HOUSE CONSTRUCTION DATE: C. 1849 SOURCE OF DATE: MAPS ARCHITECT: UNKNOWN BUILDER: UNKNOWN STYLE: 19 CENT. VERNACULAR FORM/PLAN TYPE: 3 BAY X 3 BAY W/ FLUSH 1 BAY WING ASYMMETRICAL MASS IRREGULAR PLAN SIDE HALL BETWEEN 2000 & 3000 NUMBER OF STORIES: 3.0

FOUNDATION: STORIES: 5.0 FOUNDATION: STORE EXT. WALL FABRIC: CLAPBOARD FENESTRATION: 2 OVER 2 PLAIN SURROUND ROOF TYPE: GABLE CHIMNEYS: PLAIN

DOUBLE HUNG WINDOW

RECTANGULAR OPENING

W/ ASPHALT SHINGLES IN CENTER

PHOTO NEGATIVE FILE # 21989-25

MAP

<INDICATE NORTH>



ADDITIONAL ARCHITECTURAL DESCRIPTION:

ENTRANCE CONSISTS OF A SINGLE DOOR SET WITHIN A SIMPLE MOLDED SURROUND. WOOD STOOP DATES FROM THE 1970'S. PLATE GLASS WINDOWS ON SECOND AND THIRD FLOOR PROBABLY ALSO DATE FROM THIS PERIOD.

SMALL LOT 10-30' FROM LOT LINE

SURROUNDING ENVIRONMENT: SUBURBAN WOODLAND ACROSS ROAD TO CANAL VIEWED FROM CANAL

SIGNIFICANCE:

ARCHITECTURAL SIGNIFICANCE: NOTABLE

EXAMPLE OF A LARGE SCALE VERNACULAR STRUCTURE. ORIGINAL INTEGRITY UNCOMPROMISED BY LATER ALTERATIONS. ADDS TO THE 19TH CENTURY AMBIANCE OF THE AREA.

ORIGINAL USE: AGRICULTURE ZONING: RES. LIGHT PRESENT USE: RES. LIGHT

REGISTER ELIGIBILITY: PART OF DIST.

THREATS TO SITE:

COMMENTS :

REFERENCES: OTLEY & KEILY MAP OF MERCER CO. - 1849 WM. ANDERSON MAP OF PRINCETON BASIN - 1854 LAKE & BEERS MAP OF PHILADELPHIA & TRENTON - 1860 EVERTS & STEWART ATLAS OF MERCER CO. - 1875 EVERTS & STEWART ATLAS OF MERCER CO. - 1890

NEW JERSEY OFFICE OF HISTORIC PRESERV INDIVIDUAL STRUCTURE SURVEY FORM	ATION HISTORIC SITES INVENTORY #
HISTORIC NAME: W BLACK HOUSE	COMMON NAME:
LOCATION: 421 ALEXANDER STREET	MILE 31.40. 3 BLOCK 1205 LOT 00045
UNICIPALITY/COUNTY: PRINCETON BASIN	, PRINCETON TWP., MERCER CO.
USGS QUAD: PRINCETON	UTM REFERENCES:
OWNER/ADDRESS: BAILEY, LAWRENCE	ZONE/NORTHING/EASTING
30 BANK STREET, PRINCE	TON
DESCRIPTION STRUCTURES PRESENT:SINGLE FAMILY HOUS	E
CONSTRUCTION DATE: C. 1875	SOURCE OF DATE: MAPS
ARCHITECT: UNKNOWN	Builder: Unknown
STYLE: VERNACULAR FEDERAL	FORM/PLAN TYPE: 3 BAY X 4 BAY Symmetrical mass L Shaped Plan
*	SIDE HALL Between 1000 & 2000

C: STUCCO		
6 OVER 6	DOUBLE HUNG WINDOW	RECTANGULAR OPENING
PLAIN SURROUND		
GABLE	W/ CLASSICAL CORNICE	W/ ASPHALT SHINGLES
PLAIN	LEFT SIDE EXTERIOR	LEFT SIDE INTERIOR
	CCO VENEER C: STUCCO 6 OVER 6 PLAIN SURROUND GABLE PLAIN	CCO VENEER C: STUCCO 6 OVER 6 DOUBLE HUNG WINDOW PLAIN SURROUND GABLE W/ CLASSICAL CORNICE

PHOTO NEGATIVE FILE # 21989-27

MAP <INDICATE NORTH>



ADDITIONAL ARCHITECTURAL DESCRIPTION:

ENTRANCE HAS A SINGLE DOOR WITH DECORATIVE LEADED GLASS TRANSOM ALL SET WITHIN A MOLDED SURROUND. TWO 2 OVER 2 ATTIC WINDOWS IN GABLE ENDS. THERE IS EVIDENCE ON THE PLASTER THAT THERE WAS ORIGINALLY A PORCH. THIS WAS REMOVED DURING THE 1960'S WHEN THE PRESENT STOOP WAS BUILT.

SMALL LOT 10-30° FROM LOT LINE

SURROUNDING ENVIRONMENT: SUBURBAN WOODLAND ACROSS ROAD TO CANAL VIEWED FROM CANAL

SIGNIFICANCE:

ARCHITECTURAL SIGNIFICANCE: NOTABLE

ONE OF FIVE 3 BAY SIDE AHLL HOUSES ALONG THIS SECTION OF THE CANAL, ALHTOUGH A COMMON HOUSE TYPE ALONG THE CANAL. THIS ENSEMBLE OF BUILDINGS HELPS TO MAINTAIN THE 19TH CENTURY AMBIANCE OF THE CANAL. ORIGINAL INTEGRITY OF THIS HOUSE PARTIALLY COMPROMISED BY ALTERATIONS TO FRONT FACADE.

ORIGINAL USE: RES. LIGHT ZONING: RES. LIGHT PRESENT USE: RES. LIGHT

REGISTER ELIGIBILITY: PART OF DIST.

THREATS TO SITE:

COMMENTS :

REFERENCES: EVERTS & STEWART ATLAS OF MERCER CO. - 1875 EVERTS & STEWART ATLAS OF MERCER CO. - 1890

NEW JERSEY OFFICE OF HISTORIC PRESERVATION HISTORIC SITES INVENTORY # INDIVIDUAL STRUCTURE SURVEY FORM HISTORIC NAME: M VOORHEES HOUSE LOCATION: 417 ALEXANDER STREET COMMON NAME: MILE 31.40. 4 BLOCK 1205 LOT 00043 UNICIPALITY/COUNTY: PRINCETON BASIN, PRINCETON TWP., MERCER CO. USGS QUAD: PRINCETON UTM REFERENCES: OWNER/ADDRESS: MEYER, NOEL M ZONE/NORTHING/EASTING PO BOX 227. PRINCETON -----DESCRIPTION STRUCTURES PRESENT: SINGLE FAMILY HOUSE W/ OUT BUILDINGS GARAGE CONSTRUCTION DATE: C. 1854 SOURCE OF DATE: MAPS ARCHITECT: UNKNOWN BUILDER: UNKNOWN STYLE: GREEK REVIVAL FORM/PLAN TYPE: 3 BAY X 3 BAY SYMMETRICAL MASS W/INFLUENCES OF ITALIANATE L SHAPED PLAN SIDE HALL BETWEEN 1000 & 2000

NUMBER OF STORIES: 2.0 FOUNDATION: STUCCO VENEER EXT. WALL FABRIC: CLAPBOARD ASPHALT SIDING FENESTRATION: 6 OVER 6 DOUBLE HUNG WINDOW RECTANGULAR OPENING ROOF TYPE: W/ PAIRED BRACKETS W/ ASPHALT SHINGLES GABLE CHIMNEYS: PLAIN RIGHT SIDE INTERIOR

MAP <INDICATE NORTH>

PHOTO NEGATIVE FILE # 21989-26

ADDITIONAL ARCHITECTURAL DESCRIPTION:

PORCH HAS SOUARE POSTS WITH SIMPLE BLOCK CAPITALS AND A BRACKETED CORNICE. ENTRANCE HAS AN ITALIANATE STYLED DOOR, WITH TWO ROUND HEADED PANELS, AND A THREE PANE TRANSOM ALL SET WITHIN A MOLDED SURROUND. THE WINDOW SURROUNDS HAVE EARS AND A SLIGHT PEDIMENT EFFECT ACROSS THE TOP.



SMALL LOT 10-30" FROM LOT LINE

SURROUNDING ENVIRONMENT: SUBURBAN WOODLAND ACROSS ROAD TO CANAL VIEWED FROM CANAL

SIGNIFICANCE:

ARCHITECTURAL SIGNIFICANCE: SIGNIFICANT

ONE OF FIVE 3 BAY SIDE AHLL HOUSES ALONG THIS SECTION OF THE CANAL, ALTHOUGH A COMMON HOUSE TYPE ALONG THE CANAL. THIS ENSEMBLE OF BUILDINGS HELPDS TO MAINTAIN THE 19TH CENTURY AMBIANCE OF THE CANAL. THE DETAILING ON PORCH AND AROUND WINDOWS IS MORE HIGH STYLE THAN THE OTHER HOUSES IN PRINCETON BASIN. ORIGINAL INTEGRITY IS ONLY SLIGHTLY UNCOMPROMISED BY ALTERATION TO SIDE FACADE MATERIALS.

ORIGINAL USE: RES. LIGHT ZONING: RES. LIGHT PRESENT USE: RES. LIGHT

REGISTER ELIGIBILITY: PART OF DIST.

THREATS TO SITE:

COMMENTS :

REFERENCES: WM. ANDERSON MAP OF PRINCETON BASIN - 1854 LAKE & BEERS MAP OF PHILADELPHIA & TRENTON - 1860 EVERTS & STEWART ATLAS OF MERCER CO. - 1875 EVERTS & STEWART ATLAS OF MERCER CO. - 1890

	the second second second second warmen and second
NEW JERSEY OFFICE OF HISTORIC PRESERVAT	ION HISTORIC SITES INVENTORY #
INDIVIDUAL STRUCTURE SURVEY FORM	
HISTORIC NAME:	COMMON NAME:
HISTORIC NAME: LOCATION: 413 ALEXANDER STREET	MILE 31.40. 5 BLOCK 1205 LOT 00058
UNICIPALITY/COUNTY: PRINCETON BASIN, USGS QUAD: PRINCETON	
OWNER/ADDRESS: TRUSTEES OF PRINCETON UN	
BOX 35, NEW SO BLDG, PRI	NCETON
DESCRIPTION	
STRUCTURES PRESENT: SINGLE FAMILY HOUSE	
CONSTRUCTION DATE: C. 1880	SOURCE OF DATE: VISUAL
ARCHITECT: UNKNOWN	BUILDER: UNKNOWN
STYLE: 19 CENT. VERNACULAR	FORM/PLAN TYPE: 2 BAY X 2 BAY
	ASYMMETRICAL MASS
	L SHAPED PLAN
	SIDE HALL
	BETWEEN 1000 & 2000
NUMBER OF STORIES: 2.0	
FOUNDATION. STUCCO VENEED	

NUMBER OF STORIES: 2.0 FOUNDATION: STUCCO VENEER EXT. WALL FABRIC: ALUMINUM FENESTRATION: 1 OVER 1 PLAIN SURROUND ROOF TYPE: GABLE CHIMNEYS: PLAIN

DOUBLE HUNG WINDOW

RECTANGULAR OPENING

W/ ASPHALT SHINGLES IN CENTER

PHOTO NEGATIVE FILE # 21989-28

MAP

<INDICATE NORTH>



ADDITIONAL ARCHITECTURAL DESCRIPTION:

PORCH HAS WROUGH IRON COLUMNS AND SIMPLE SHED ROOF.

SMALL LOT 10-30' FROM LOT LINE

SURROUNDING ENVIRONMENT: SUBURBAN WOODLAND ACROSS ROAD TO CANAL VIEWED FROM CANAL

SIGNIFICANCE:

ARCHITECTURAL SIGNIFICANCE: NONE NOTABLE

ORIGINAL INTEGRITY COMPROMISED BY ALTERATIONS TO SIDING AND PORCH.

CONTRACTOR DURING THE RAY AND A

DRIGINAL USE: RES. LIGHT PRESENT USE: RES. LIGHT ZONING: RES. LIGHT REGISTER ELIGIBILITY: PART OF DIST.

THREATS TO SITE:

COMMENTS:

REFERENCES: EVERTS & STEWART ATLAS OF MERCER CO. - 1890

NEW JERSEY OFFICE OF HISTORIC PRESERVATION HISTORIC SITES INVENTORY # INDIVIDUAL STRUCTURE SURVEY FORM -----HISTORIC NAME: N STOUT HOUSE COMMON NAME: LOCATION : 409 ALEXANDER STREET MILE 31.40. 6 BLOCK 1205 LOT 00042 INICIPALITY/COUNTY: PRINCETON BASIN, PRINCETON TWP., MERCER CO. UTM REFERENCES: USGS QUAD: PRINCETON OWNER/ADDRESS: ROSSI, NELLO **70NF/NORTHING/EASTING** PO BOX 548. PRINCETON ----------DESCRIPTION STRUCTURES PRESENT:SINGLE FAMILY HOUSE W/ OUT BUILDINGS GARAGE SHED CONSTRUCTION DATE: C. 1875 SOURCE OF DATE: MAPS ARCHITECT: UNKNOWN BUILDER: UNKNOWN STYLE: 19 CENT. VERNACULAR FORM/PLAN TYPE: 3 BAY X 4 BAY SYMMETRICAL MASS L SHAPED PLAN SIDE HALL BETWEEN 1000 & 2000

NUMBER OF STORIES: 2.0 FOUNDATION: STUCCO VENEER EXT. WALL FABRIC: CLAPBOARD FENESTRATION: 6 OVER 6 PLAIN SURROUND ROOF TYPE: GABLE CHIMNEYS: PLAIN

ASPHALT SIDING DOUBLE HUNG WINDOW

W/ ASPHALT SHINGLES

LEFT SIDE INTERIOR

RECTANGULAR OPENING

PHOTO NEGATIVE FILE # 21989-29

MAP

<INDICATE NORTH>



ADDITIONAL ARCHITECTURAL DESCRIPTION:

COLONIAL REVIVAL DATES FROM THE 1920'S AND HAS SINCE BEEN INFILLED. ENTRANCE CONSISTS OF SINGLE DOOR WITH TRANSOM ABOVE.

LARGE LOT 10-30' FROM LOT LINE

SURROUNDING ENVIRONMENT: SUBURBAN WOODLAND ACROSS ROAD TO CANAL VIEWED FROM CANAL

SIGNIFICANCE:

ARCHITECTURAL SIGNIFICANCE: NOTABLE

ONE OF FIVE 3 BAY SIDE HALL HOUSES ALONG THIS SECTION OF THE CANAL, ALTHOUGH A COMMON HOUSE TYPE ALONG THE CANAL. THIS ENSEMBLE HELPS TO MAINTAIN THE 19TH CENTURY AMBIANCE OF THE CANAL. ORIGINAL INTE-GRITY PARTIALLY COMPROMISED BY ALTERATIONS TO PORCH AND SIDING.

DRIGINAL USE: RES. LIGHT ZONING: RES. LIGHT PRESENT USE: RES. LIGHT

REGISTER ELIGIBILITY: PART OF DIST.

THREATS TO SITE:

COMMENTS :

REFERENCES: EVERTS & STEWART ATLAS OF MERCER CO. - 1875 EVERTS & STEWART ATLAS OF MERCER CO. - 1890

INDIVIDUAL STRUCTURE SURVEY FORM	
HISTORIC NAME: I STOCKTON HOUSE	COMMON NAME: STEINLINE HOUSE
LOCATION: 403 ALEXANDER STREET	MILE 31.40. 7 BLOCK 1205 LOT 00041
JNICIPALITY/COUNTY: PRINCETON BASIN	PRINCETON TWP., MERCER CO.
USGS QUAD: PRINCETON	UTM REFERENCES:
OWNER/ADDRESS: STEINLINE, THOMAS	ZONE/NORTHING/EASTING
403 ALEXANDER STREET	
DESCRIPTION	
STRUCTURES PRESENT: SINGLE FAMILY HOUSE	E
CONSTRUCTION DATE: C. 1860	SOURCE OF DATE: MAPS
ARCHITECT: UNKNOWN	BUILDER: UNKNOWN
STYLE: 19 CENT. VERNACULAR	FORM/PLAN TYPE: 3 BAY X 2 BAY
	SYMMETRICAL MASS
	L SHAPED PLAN
	SIDE HALL
	BETWEEN 1000 \$ 2000
NUMBER OF STORIES: 2.D	BETWEEN 1000 & 2000
NUMBER OF STORIES 7.0	

EXT. WALL FABR	IC: ALUMINUM				
FENESTRATION:	6 OVER 6	6 OVER 1	DOUBLE	HUNG	WINDOW
	RECTANGULAR OPENING	PLAIN SURROUND			
ROOF TYPE:	GABLE	W/ ASPHALT SHINGLES			
CHIMNEYS:	PLAIN	LEFT SIDE INTERIOR	BOILER	FLUE	
	LEFT SIDE EXTERIOR				

PHOTO NEGATIVE FILE # 21989-30

FOUNDATION: STUCCO VENEER

MAP

.

<INDICATE NORTH>



ADDITIONAL ARCHITECTURAL DESCRIPTION:

"COLONIAL" ENTRANCE PEDIMENT IS NOT ORIGINAL. IT PROBABLY DATES FROM THE 1960's.

SMALL LOT 10-30" FROM LOT LINE

SURROUNDING ENVIRONMENT: SUBURBAN WOODLAND ACROSS ROAD TO CANAL VIEWED FROM CANAL

SIGNIFICANCE:

ARCHITECTURAL SIGNIFICANCE: NOTABLE

ONE OF FIVE 3 BAY SIDE AHLL HOUSES ALONG THIS SECTION OF THE CANAL, ALTHOUGH A COMMON HOUSE TYPE ALONG THE CANAL. THIS ENSEMBLE HELPS TO MAINTAIN THE 19TH CENTURY AMBIANCE OF THE CANAL. ORIGINAL INTEGRITY PARTIALLY COMPROMISED BY ALTERATIONS TO SIDING AND ENTRANCE.

DRIGINAL USE: RES. LIGHT ZONING: RES. LIGHT PRESENT USE: RES. LIGHT

REGISTER ELIGIBILITY: PART OF DIST.

THREATS TO SITE:

COMMENTS :

REFERENCES: LAKE & BEERS MAP OF PHILADELPHIA & TRENTON - 1860 EVERTS & STEWART ATLAS OF MERCER CO. - 1875 EVERTS & STEWART ATLAS OF MERCER CO. - 1890

FHR-8-300 (11-78)

United States Department of the Interior Heritage Conservation and Recreation Service

National Register of Historic Places Inventory—Nomination Form

For HCRS use only received date entered

See instructions in How to Complete National Register Forms Type all entries—complete applicable sections

.

1. Name

historic Blackwell's Mills Section -- Delaware and Raritan Canal Historic District

and/or common

2. Location			
street & number Canal Road at Bla	ackwell's Mills Caus	eway	not for publication
city, town Franklin Township	vicinity of	congressional district	
state New Jersey code	county	Somerset	code
3. Classification			
Category Ownership	Status <u>×</u> occupied <u>unoccupied</u> work in progress Accessible <u>×</u> yes: restricted <u>×</u> yes: unrestricted <u>no</u>	Present Use _X_agriculture commercial educational entertainment government industrial military	museum X park X private residence religious scientific X transportation other:
name Multiple see attache	d list		
street & number			
city, town Blackwell's Mills	vicinity of	state N	lew Jersey
5. Location of Lega	al Descriptio	on	
courthouse, registry of deeds, etc. Fr	anklin Township Hal	1	4
street & number 475 De Mott Lane			
city, town Somerset	t t	state	New Jersey
6. Representation	in Existing S	Surveys	•
ttle NJHSI D & R Canal	has this proj	perty been determined ele	gible? <u>ves</u> n
date 1979-1981		federal _X_ state	county loca
depository for survey records NJ Offic	e of Cultural and Er	nvironmental Service	S

city, town 109 West State St., Trenton

state NJ 08625

DESCRIPTION:

The Blackwell's Mills section of the D & R Canal Historic District is a long strip of land laying contiguous to and east of the Delaware and Raritan Canal. The 15 structures in the district are primarily located along Canal Road which parallels the canal. There is a strong rural character to the district with over 3/4 of the area devoted to farming operations. All of the structures except for a woodshop at Canal Road and Blackwell's Mills Road are or were residences. The density is quite low with most of the houses set back from Canal Road. Most of the older structures are or were connected to medium sized farms, and many still retain their 19th century barns, sheds, and silos. The remaining (St) century buildings are mostly vernacular with a few Italianate styled houses. Removed from the pressures of urban sprawl, Blackwell's Mills has been able to retain its 19th century slower paced lifestyle. What little 20th century development that has occurred is scattered and unobtrusive.

The topography of the district is flat along the canal, giving way to gently rolling hills to the east. A dense growth of trees lines Canal Road on both sides, creating a canopy which dots the well-manicured lawns and farmyards. Most of the remaining land is cultivated.

Almost all the houses are single family, two stories tall, and contain about 1500 square feet. All the buildings, except the bridgetender's house, are wood frame, originally clad in clapboard. Some of these homes have been "modernized" with asbestos shingles or aluminum siding. The style of the buildings reflects the rural vernacular character of the area, with the dates and building activities based on mapping information and deed research rather than on visual association with prevalent styles in American architecture.

There are two buildings which can be classified with an architectural style. One is the F. Blackwell house on Canal Road (43.42.01). This house, built in the 1850's, reflects the Italianate style which had become popular shortly before the Civil War. Windows with projecting pediments supported on brackets, paired round headed attic windows and bracketed cornice all contribute to the Italianate feeling of this structure. The other high style structure is the P.W. Wyckoff house, also on Canal Road (44.89.01). This structure is an excellent example of Italian Villa style, complete with projecting center bay and bracketed cornice. Although some of the windows on the first floor have been replaced, those on the second floor exhibit typical Italianate features.

The remaining buildings in the district are quite varied in their massing and plans. They range from the 18th century farmhouse with 19th century additions (42.97.02 and 43.70.06) to the more formal three bay center hall houses as typified by the D.C. Van Duyn house (43.53.02) and the bridgetender's house (43.70.01).

Virtually all the buildings were and are presently single family residences. The two intrusions within the district consist of small "developer" homes, which are in scale with the historic structures. Those structures built after 1930 constitute only 7% of the total structures in the district.

44.892

The historic district is distinguished from its surroundings by its close proximity and visual relationship to the Delaware and Raritan Canal.

1751 - 44.89.04 - connectore CHECK

SIGNIFICANCE:

The Blackwell's Mills historic district enjoys a unique distinction among the settlements along this section of the Delaware and Raritan Canal in that the canal has had little or no economic impact on the surrounding area. Most of the farms along the canal were in operation and prosperous by the Revolutionary War. The construction of the canal provided a link to the cities that were markets for the farmers' goods, but the nearest loading basin is in East Millstone to the north and it is doubtful that much produced was shipped by canal boat. The small scale industries associated with a farming community, i.e., grain mills and a general store, were located on the Millstone River and River Road, about ½ mile west of the canal. The Blackwell's Mills district has remained virtually unaltered since the mid 19th century, devoid of most infill and intrusive new development. Its ability to retain its agrarian character provides a glimpse of rural America in the 19th century.

9. Major Bibliographical References

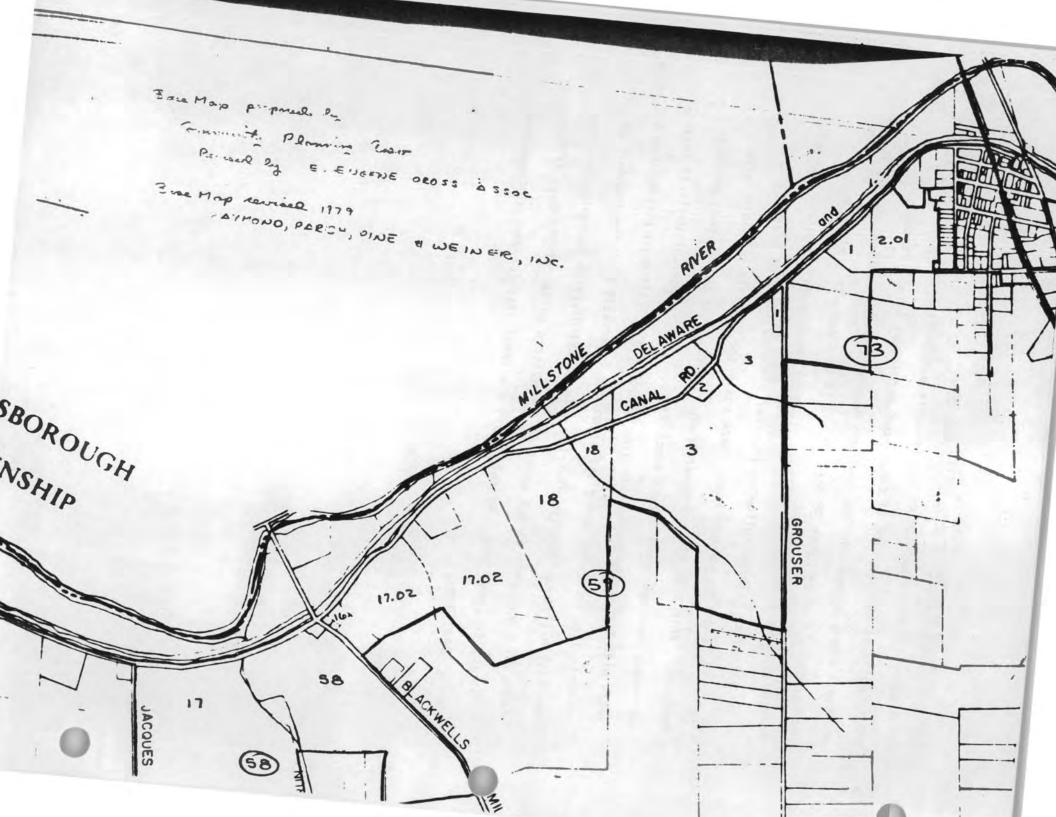
See attached sheet

10. Geogra	phical Data		
Acreage of nominated prop Quadrangle name Monmo UMT References			Quadrangle scale 1:24000
A Zone Easting C E G		B Zone E D F H	asting Northing
Verbal boundary descrip	ption and justification		
See attached shee		4	÷ .
List all states and count	ties for properties ove	rlapping state or cour	nty boundaries
itate	code	county	code
tate	code	county	code
rganization Delaware treet & number 25 C.	alhoun Street		1 May 1980
ity or town Trenton		state	
2. State Hi			fficer Certification
he evaluated significance of	a construction of the second second		
he evaluated significance o		local	
national as the designated State Hist 65), I hereby nominate this ccording to the criteria and	state toric Preservation Officer property for inclusion in procedures set forth by	for the National Historic the National Register and	Preservation Act of 1966 (Public Law 89- d certify that it has been evaluated on and Recreation Service.
national as the designated State Hist 65), I hereby nominate this ccording to the criteria and tate Historic Preservation (state toric Preservation Officer property for inclusion in procedures set forth by	for the National Historic the National Register and	d certify that It has been evaluated on and Recreation Service.
tle	state toric Preservation Officer property for inclusion in procedures set forth by	for the National Historic the National Register and the Heritage Conservatio	d certify that it has been evaluated
national as the designated State Hist 65), I hereby nominate this coording to the criteria and tate Historic Preservation (tate For HCRS use only	state toric Preservation Officer property for inclusion in procedures set forth by Officer signature	for the National Historic the National Register and the Heritage Conservatio	d certify that it has been evaluated on and Recreation Service.

Chief of Registration

VERBAL BOUNDARY DESCRIPTION AND JUSTIFICATION

The Blackwell's Mills section of the Delaware and Raritan Canal historic district begins at the junction of Canal Road and Jaques Lane. Proceeding southeast along Jaques Lane the southern boundary of the section follows the rear property line of block 58 lots 17 and 58 to Blackwell's Mills Road. Turning northwest along Blackwell's Mills Road the southern boundary proceeds in an irregular fashion following the rear property lines of block 59 lots 17.02, 18, and 3 to Grouser Road. Once again the district boundary turns northwest, this time along Grouser Road. The district border then proceeds northeast then northwest around block 73 lots 1, 1.1, and 1.2 until it intersects with the southern property line of lot 2.04. Following this southern property line northeast the district. The canal district boundary then proceeds in a northerly direction along the western border of the East Millstone district to Canal Road. At this point the canal district proceeds eastward along Canal Road.



NEW JERSEY OFFICE OF HISTORIC PRESERVATION HISTORIC SITES INVENTORY # INDIVIDUAL STRUCTURE SURVEY FORM HISTORIC NAME: COMMON NAME: LUND HOUSE OCATION: 691 CANAL ROAD MILE 42.97. 1 BLOCK 0036 LOT 00017 MUNICIPALITY/COUNTY: FRANKLIN TWP., SOMERSET CO. UTM REFERENCES: USGS QUAD: MONMOUTH JUNCTION OWNER/ADDRESS: LUND, GAAR T. ZONE/NORTHING/EASTING RD 3, BOX 383C, SOMERSET DESCRIPTION STRUCTURES PRESENT:SINGLE FAMILY HOUSE CONSTRUCTION DATE: C. 1975 SOURCE OF DATE: VISUAL ARCHITECT: UNKNOWN BUILDER: UNKNOWN STYLE: 20 CENT. DEVELOPER FORM/PLAN TYPE: FOUNDATION: EXT. WALL FABRIC: FENESTRATION: **ROOF TYPE:**

PHOTO NEGATIVE FILE # 02348-1

CHIMNEYS:

MAP <INDICATE NORTH>



ADDITIONAL ARCHITECTURAL DESCRIPTION:

SURROUNDING ENVIRONMENT: SCATTERED BLDGS. AGRICULTURAL ACROSS ROAD TO CANAL VIEWED FROM CANAL

SIGNIFICANCE:

ORIGINAL USE: RES. LIGHT ZONING: AGRICULTURE PRESENT USE: RES. LIGHT

REGISTER ELIGIBILITY: NO

THREATS TO SITE:

COMMENTS:

REFERENCES:

NEW JERSEY OFFICE OF HISTORIC PRESERVATION HISTORIC SITES INVENTORY # INDIVIDUAL STRUCTURE SURVEY FORM HISTORIC NAME: COMMON NAME: ROSENBERG HOUSE OCATION: 655 CANAL ROAD MILE 43.28. 1 BLOCK 0036 LOT 00017 MUNICIPALITY/COUNTY: FRANKLIN THP., SOMERSET CO. USGS QUAD: MONMOUTH JUNCTION UTM REFERENCES: OWNER /ADDRESS: ROSENBERG, SEYMOUR ZONE/NORTHING/EASTING RD 3, BOX 385, SOMERSET ---------DESCRIPTION STRUCTURES PRESENT:SINGLE FAMILY HOUSE SOURCE OF DATE: VISUAL CONSTRUCTION DATE: C. 1950 ARCHITECT: UNKNOWN BUILDER: UNKNOWN STYLE: 20 CENT. DEVELOPER FORM/PLAN TYPE: FOUNDATION: EXT. WALL FABRIC:

PHOTO NEGATIVE FILE # 02348-2

FENESTRATION: ROOF TYPE: CHIMNEYS:

MAP <INDICATE NORTH>



Cianto Bratisma

ADDITIONAL ARCHITECTURAL DESCRIPTION:

SURROUNDING ENVIRONMENT: SCATTERED BLDGS. AGRICULTURAL ACROSS ROAD TO CANAL VIEWED FROM CANAL

SIGNIFICANCE:

ORIGINAL USE: RES. LIGHT ZONING: AGRICULTURE PRESENT USE: RES. LIGHT

REGISTER ELIGIBILITY: NO

THREATS TO SITE:

COMMENTS:

REFERENCES:

HISTORIC NAME: A. VOORHEES HOUSE	
OCATION: 110 JAQUES LANE	MILE 43.36. 1 BLOCK 0036 LOT 00018
MUNICIPALITY/COUNTY: FRANKLIN THP., SO	DMERSET CO.
USGS QUAD: MONMOUTH JUNCTION	UTH REFERENCES:
OWNER/ADDRESS: STATE OF NEW JERSEY State House, Trenton	ZONE/NORTHING/EASTIN
DESCRIPTION	
STRUCTURES PRESENT:SINGLE FAMILY HOUSE GARAGE	AGRICULTURE COMPLEX W/ OUT BUILDING BARN
CONSTRUCTION DATE: C. 1785	SOURCE OF DATE: VISUAL
ARCHITECT: UNKNOWN	BUILDER: UNKNOWN
STYLE: GREEK REVIVAL	FORM/PLAN TYPE: 8 BAY X 2 BAY
19 CENT. VERNACULAR	ASYMMETRICAL MASS
	RECTANGULAR PLAN
	CENTER HALL
	BETWEEN 2000 & 300

DOUBLE HUNG WINDOW	RECTANGULAR OPENING
GAMBREL	W/ ASPHALT SHINGLES
IN CENTER	
	GAMBREL

PHOTO NEGATIVE FILE # 02348-5

MAP

SINDICATE NORTH



ADDITIONAL ARCHITECTURAL DESCRIPTION:

PORCH HAS TURNED POSTS AND SIMPLE CORNICE. GREEK REVIVAL STYLE ENTRANCE WITH PILASTERS FLANKING SINGLE DOORS. FOUR PANE CASEMENT EYEBROW WINDOWS ON SECOND FLOOR ON LEFT SECTION. CENTER SECTION OF BUILDING APPEARS OLDEST, POSSIBLY DATING FROM THE LATE 18TH CENTURY. LEFT SECTION DATES FROM FIRST HALF OF THE 19TH CENTURY AND FAR RIGHT SHED ROOFED SECTION DATES FROM c. 1950's. COMPLEX OF TIMBER FRAMED WOOD AND SHINGLED SHEATHED BARNS ARE LOCATED AT REAR OF HOUSE.





COMPLEX OF THREE LATE 19 CENTURY TO EARLY 20 CENTURY BARNS

RURAL FARM > 100" FRM LOT LINE

SURROUNDING ENVIRONMENT: RURAL/OPEN SPACE AGRICULTURAL ACROSS ROAD TO CANAL VIEWED FROM CANAL

SIGNIFICANCE:

ARCHITECTURAL SIGNIFICANCE: NOTABLE

EXAMPLE OF RURAL VERNACULAR FARM COMPLEX, COMMON ALONG PARTS OF THE CANAL. VARIOUS ADDITIONS SHOW THE EVOLUTION OF A STRUCTURE TO MEET CHANGING FAMILY NEEDS. 19TH CENTURY INTEGRITY BASICALLY UNCOMPROMISED BY LATER ADDITIONS AND THE HOUSE ADDS TO THE RURAL AMBIANCE OF THE CANAL ENVIRONS.

HISTORICAL SIGNIFICANCE: SIGNIFICANT

ONE OF THE EARLIEST FARM HOUSES IN THIS AREA. ORIGINALLY PART OF THE HARRISON TRACT, 280 ACRES WERE GIVEN TO JAQUES CORTELYOU II FOR COMPENSATION FOR SURVEYING THE HARRISON TRACT. CORTELYOU SOLD THE PROPERTY FROM MIDDLEBUSH ROAD TO THE MILLSTONE RIVER ADJOINING SIX MILE BROOK TO ABRAHAM VAN VOORHEES IN 1726 FOR 475 POUNDS STERLING. WHEN VAN VOORHEES DIED IN 1785 HIS PROPERTY WAS DIVIDED AMONG HIS SONS. THE HOUSE WAS PROBABLY BUILT SHORTLY AFTER THIS DATE.

IN ADDITION FARM OPERATIONS HAVE TURNED UP EVIDENCE THAT THE SITE WAS USED AS A CAMP SITE BY THE LENI LENAPE INDIANS.

RIGINAL USE: RES. LIGHT ZONING: AGRICULTURE PRESENT USE: RES. LIGHT

REGISTER ELIGIBILITY: PART OF DIST.

THREATS TO SITE:

COMMENTS:

REFERENCES: OTLEY & KEILY MAP OF SOMERSET CO. - 1850 LAKE & BEERS MAP OF PHILADELPHIA & TRENTON - 1860 BEERS ATLAS OF SOMERSET CO. - 1873

RECORDED BY: STEVEN BAUER & DAVID GIBSON DATE: 1979 - 1980

ORGANIZATION: DELAWARE & RARITAN CANAL COMMISSION

INDIVIDUAL STRUCTURE SURVEY FORM		
HISTORIC NAME: F. BLACKWELL HOUSE CATION: 137 BLACKWELLS MILLS ROAD		
MUNICIPALITY/COUNTY: FRANKLIN THP., S	OMERSET CO.	
USGS QUAD: MONMOUTH JUNCTION		
DWNER/ADDRESS: DEPT OF CONS & ECON DEV STATE HOUSE, TRENTON		ZONE/NORTHING/EASTING
DESCRIPTION		
STRUCTURES PRESENT:SINGLE FAMILY HOUSE BARN	AGRICULTURE COMPI	EX GARAGE
CONSTRUCTION DATE: C. 1850	SOURCE OF DATE: I	APS
ARCHITECT: UNKNOWN	BUILDER: UNKNOWN	
	FORM/PLAN TYPE:	3 BAY X 2 BAY W/ TWO WINGS
STYLE: GREEK REVIVAL TUSCAN REVIVAL		ASYMMETRICAL MASS Rectangular plan

NUMBER OF STORIES: 2.00 BRICK FOUNDATION: STONE EXT. WALL FABRIC: CLAPBOARD FENESTRATION: 6 OVER 6 FLAT MOLDED LINTEL ROOF TYPE: GABLE W/ ASPHALT SHINGLES HIMNEYS: PLAIN

DOUBLE HUNG WINDOW W/ BRACKETS W/ PAIRED BRACKETS BOTH SIDES INTERIOR

RECTANGULAR OPENING

W/ SLATE TILES

NEGATIVE FILE # 02348-6 PHOTO


MAP <INDICATE NORTH>



DDITIONAL ARCHITECTURAL DESCRIPTION:

ENTRANCE HAS PILASTERS WITH MOLDED CAPS SUPPORTING PLAIN ARCHITRAVE AND CORNICE. PAIRED GABLE WINDOWS IN CENTER SECTION ARE ARCHED. EYEBROW WINDOWS IN LEFT SECTION IS INDICA-TIVE OF GREEK REVIVAL STYLE. LEFT SECTION APPEARS TO BE THE OLDEST, DATING FROM THE FIRST HALF OF THE 19TH CENTURY. THE LARGE CENTER SECTION DATES FROM THE 1850'S. THE RIGHT SECTION DATES FROM c. 1940 AS DOES THE WRAP AROUND ENCLOSED PORCH ON THE LEFT SIDE. COMPLEX OF WOOD BARNS AND SHEDS TO REAR OF HOUSE. STRUCTURE RECENTLY RESTORED BY DEPT. OF ENVIRONMENTAL PROTECTION.





BARN & STABLE COMPLEX

RURAL FARM 30-60" FROM LOT LINE RETAINING WALLS

SURROUNDING ENVIRONMENT: RURAL/OPEN SPACE AGRICULTURAL ACROSS ROAD TO CANAL VIEWED FROM CANAL

SIGNIFICANCE:

ARCHITECTURAL SIGNIFICANCE: OUTSTANDING

EXCELLENT EXAMPLE OF HIGH STYLE ARCHITECTURE RARE ALONG CANAL. EXCELLENT DETAILS ALONG CORNICE AND WINDOWS. BEST EXAMPLE OF STYLE ALONG THIS SECTION OF THE CANAL.

ORIGINAL USE: RES. LIGHT ZONING: AGRICULTURE PRESENT USE: RES. LIGHT

REGISTER ELIGIBILITY: PART OF DIST.

THREATS TO SITE:

COMMENTS:

REFERENCES: OTLEY & KEILY MAP OF SOMERSET CO. - 1850 LAKE & BEERS MAP OF PHILADELPHIA & TRENTON - 1860 BEERS ATLAS OF SOMERSET CO. - 1873



STATE OF NEW JERSEY DEPARTMENT OF ENVIRONMENTAL PROTECTION HELEN C. FENSKE, ASSISTANT COMMISSIONER CN 402 TRENTON, N.J. 08625 609-292-3541

MEMORANDUM

16 November 1987

TO: Paul Stern

FROM: Garry Stone

SUBJECT: F. Blackwell House

Thank you for the initiative and assistance of your staff. They were correct. Your headquarters building is a significantly older structure than indicated in the historic sites inventory for the canal. Attached is a copy of my report.

cc. F. Guidotti T. Karshner F. Blackwell House 137 Blackwell Mills Road D & R Canal mile 43.53.01 (Canal Park Office)

The F. Blackwell House is a late 18th-century structure that was extended and redecorated during the third quarter of the 19th-century, and extended again and superficially redecorated in the mid 20th century. All sections of the structure are frame.

The late 18th-century portion of the building is three bays wide, two rooms deep, and two stories and a tall attic in height. The plan is that of a side stair passage next to front and back rooms. The front room is noticeably larger and with a very large fireplace, so that this may be more of a front living room ("hall") with a chamber behind, rather than a double parlor plan. Little of the original trim survives on the ground floor except for part of the surround of the rear fireplace, most of the stair, and, possibly, the baseboards.

The second floor survives almost intact, except for some obvious colonial revival closets and doorways, and the removal of the 18th-century hardware from two doors. This hardware, a box lock and two pairs of decorative strap hinges, was remounted on the ground floor. It should be remounted in its original locations by a restoration carpenter.

The attic has always been an unfinished storage space. Three generations of nails (hand wrought, machine cut, and wire) for hanging items are driven into the sides of the roof collar beams. The 20th-century fiber board lining of the attic should be removed.

The date of the 18th-century portion is based on the use of hand-wrought nails in original construction (studs to gable rafters) plus the generous proportions and relatively sophisticated plan of the building.

Early during the third quarter of the 19th century, the ground floor door and window openings were retrimmed, the doors replaced, and the exterior reworked in the Italianate style. The exterior renovations were extensive. They included built-in gutters with bracketted cornices, round-headed attic windows, and a small front porch with bracketted cornice. At the same time, the house was extended to the west by moving up an old structure to serve as a kitchen wing. A simply constructed, one and a half story building, it was extended with a shed and south facing porch. The main ground floor room was the kitchen, while the shed provided storage and access to the servants bedrooms in the loft.

The new kitchen was also an 18th-century building. Reused gable study visible from the roof space were originally

secured with completely hand wrought nails. Three of its original roof rafter pairs survive. They are heavy, hewn members mortised, tenoned, and pinned at their apices, with now vacant dove-tailed half lapped joints for the original hewn collars.

In the 20th century, a two-story colonial revival addition was made to the east side of the building.

The dwelling is in need of exterior maintenance and restoration. A careful paint job is needed (scraping, sanding, caulking, and painting) with oil paints, and the gutters need to be lined with a membrane or terne-coated stainless steel. In the long run, the facade should be restored to match the conditions shown in the c.1895-1910 photographs: front porch reconstructed, kitchen porch restored, and picket fence constructed.

In the yard behind the dwelling are two significant contributing structures: a 19th-century corn crib and a late 19th-century or early 20th-century barn. Some of the Scotch Pine that screen them from the dwelling should be removed so that the building complex can be "read" as a former farmstead by motorists on canal road. The present use of the agricultural buildings as a maintenance complex is a sympathetic adaptive reuse.

Natural and Historic Resource Group Garry Stone with the assistance of Paul Taylor, John Auciello, and Dorna Cooper 13 November 1987

HISTORIC NAME: D.C. VAN DUYN HOUSE	COMMON NAME: LEMLI HOUSE
CATION: 593 CANAL ROAD	MILE 43.53. 2 BLOCK 0058 LOT 00001
MUNICIPALITY/COUNTY: BLACKWELLS MILL.	FRANKLIN TWP., SOMERSET CO.
USGS QUAD: MONMOUTH JUNCTION	UTM REFERENCES:
DWNER/ADDRESS: LEMLI, ANTON	ZONE/NORTHING/EASTING
RD 1. BELLE MEAD	
DESCRIPTION	
TRUCTURES PRESENT: SINGLE FAMILY HOUSE	GARAGE
ONSTRUCTION DATE: C. 1825	SOURCE OF DATE: DATE STONE
RCHITECT: UNKNOWN	BUILDER: UNKNOWN
TYLE: 19 CENT. VERNACULAR	FORM/PLAN TYPE: 3 BAY X 2 BAY
W/INFLUENCES OF	SYMMETRICAL MASS
ITALIANATE	RECTANGULAR PLAN
	CENTER HALL
	BETWEEN 1000 \$ 200

NUMBER OF STORIES: 2.0 FOUNDATION: STONE EXT. WALL FABRIC: CLAPBOARD FENESTRATION: 6 OVER 6 PLAIN SURROUND ROOF TYPE: GABLE

WOOD SHINGLES BRICK RUNNING BOND DOUBLE HUNG WINDOW SHUTTERS W/ BRACKETS W/ ASPHALT SHINGLES BOTH SIDES INTERIOR

RECTANGULAR OPENING

PHOTO

CHIMNEYS:

NEGATIVE FILE # 02348-9

CORBELLED

MAP

<INDICATE NORTH>



ADDITIONAL ARCHITECTURAL DESCRIPTION:

ENTRANCE FLANKED BY PILASTERS WITH MOLDED CAP SUPPORTS AREHTTRAVE AND ELIPTICAL SHAPED PEDIMENT. PORCH AND RIGHT SIDE OF HOUSE DATE FROM 1950's.

LARGE LOT 30-60" FROM LOT LINE FENCING

SURROUNDING ENVIRONMENT: SCATTERED BLDGS. ACROSS ROAD TO CANAL VIEWED FROM CANAL

SIGNIFICANCE:

ARCHITECTURAL SIGNIFICANCE: NOTABLE

EXAMPLE OF VERNACULAR 3 BAY CENTER HALL STRUCTURE WHICH IS NOT ALL THAT COMMON ALONG THE CANAL. ORIGINAL INTEGRITY BASICALLY UNCOMPROMISED BY LATER ALTERATIONS. ADDS TO THE 19TH CENTURY AMBIANCE OF THE AREA.

HISTORICAL SIGNIFICANCE: NOTABLE

THIS HOUSE WAS ORIGINALLY A 2 FAMILY TENANT HOUSE FOR THE BLACKWELL FARM (43.53.01).

THERE IS ALSO AN INDICATION THAT THE BUILDING WAS USED AS A TAVERN AS EVIDENCED BY A NUMBER OF OLD WHISKEY AND BEER BOTTLES FOUND UNDER AND AROUND THE HOUSE.

ORIGINAL USE: RES. LIGHT ZONING: AGRICULTURE PRESENT USE: RES. LIGHT

REGISTER ELIGIBILITY: PART OF DIST.

THREATS TO SITE:

COMMENTS:

REFERENCES: OTLEY & KEILY MAP OF SOMERSET CO. - 1850 LAKE & BEERS MAP OF PHILADELPHIA & TRENTON - 1860 BEERS ATLAS OF SOMERSET CO. - 1873

NEW JERSEY OFFICE OF HISTORIC PRESERVATION HISTORIC SITES INVENTORY # INDIVIDUAL STRUCTURE SURVEY FORM HISTORIC NAME: BRIDGETENDER'S STATION COMMON NAME: BRIDGETENDER'S STATION OCATION: BLACKWELLS MILLS CAUSEWAY MILE 43.53. 3 BLOCK 0019 LOT 00003 MUNICIPALITY/COUNTY: BLACKWELLS MILL, FRANKLIN THP., SOMERSET CO. USGS QUAD: MONMOUTH JUNCTION UTH REFERENCES: OWNER/ADDRESS: STATE OF NEW JERSEY ZONE/NORTHING/EASTING STATE HOUSE, TRENTON DESCRIPTION STRUCTURES PRESENT: CANAL ARTIFACTS TELEGRAPH BLDG. SOURCE OF DATE: DATE CANAL BUILT CONSTRUCTION DATE: C. 1834 ARCHITECT: UNKNOWN BUILDER: UNKNOWN STYLE: VERNACULAR 1 BAY X 1 BAY FORM/PLAN TYPE: STICK SYMMETRICAL MASS RECTANGULAR PLAN

NUMBER OF STORIES: 1.0 FOUNDATION: CON. BLOCK EXT. WALL FABRIC: CLAPBOARD FENESTRATION: 2 OVER 1 PLAIN SURROUND ROOF TYPE: GABLE CHIMNEYS:

PHOTO **NEGATIVE FILE #**

MAP <INDICATE NORTH>

ADDITIONAL ARCHITECTURAL DESCRIPTION:

WEST FACADE, FACING CANAL, IS A BAY WINDOW OVERLOOKING THE CANAL. PANELS BELOW WINDOWS HAVE CROSSED WOOD MEMBERS. ANGLED STRUTS SPAN BETWEEN WALL AND ROOF EDGE EXCEPT AT BAY WINDOW WHERE SCALLOPED WOOD MEMBERS FORM A DECORATIVE ELEMENT.



W/ WOOD SHINGLES



DOUBLE HUNG WINDOW RECTANGULAR OPENING

SMALL LOT D-10' FROM LOT LINE FENCING

SURROUNDING ENVIRONMENT: SCATTERED BLDGS. ADJOINING CANAL VIEWED FROM CANAL

SIGNIFICANCE:

ARCHITECTURAL SIGNIFICANCE: NOTABLE

GOOD EXAMPLE OF BRIDGETENDER STRUCTURE, ONCE COMMON ALONG THE CANAL BUT NOW RARE. ORIGINAL INTEGRITY UNCOMPROMISED. BUILDING ADDS TO THE 19TH CENTURY AMBIANCE OF THE CANAL.

HISTORICAL SIGNIFICANCE: SIGNIFICANT

BRIDGETENDER'S STATIONS WERE AN INTEGRAL PART OF THE CANAL AS THEY SERVED AS OFFICES FOR THE BRIDGETENDERS WHO WOULD RAISE THE BRIDGES IN ORDER TO ALLOW CANAL BOATS TO PASS. THEY ALSO SERVED AS TELEGRAPH OFFICES.

ORIGINAL USE: IND. LIGHT ZONING: AGRICULTURE PRESENT USE: RECREATION

REGISTER ELIGIBILITY: PART OF DIST.

THREATS TO SITE:

COMMENTS:

REFERENCES:

NEW JERSEY OFFICE OF HISTORIC PRESERVATION HISTORIC SITES INVENTORY # INDIVIDUAL STRUCTURE SURVEY FORM

HISTORIC NAME: BRIDGETENDER'S HOUSE OCATION: BLACKWELLS MILLS CAUSEWAY

MUNICIPALITY/COUNTY: BLACKWELLS MILL, FRANKLIN TWP., SOMERSET CO. USGS QUAD: MONMOUTH JUNCTION OWNER/ADDRESS: STATE OF NEW JERSEY STATE HOUSE, TRENTON

DESCRIPTION STRUCTURES PRESENT: CANAL ARTIFACTS CONSTRUCTION DATE: C. 1834 ARCHITECT: UNKNOWN STYLE: 19 CENT. VERNACULAR

COMMON NAME: BRIDGETENDER'S HOUSE MILE 43.70. 1 BLOCK 0060 LOT 00001

UTM REFERENCES:

ZONE/NORTHING/EASTING

CANAL HOUSE SOURCE OF DATE: DATE CANAL BUILT BUILDER: UNKNOWN 3 BAY X 4 BAY FORM/PLAN TYPE:

SYMMETRICAL MASS L SHAPED PLAN CENTER HALL BETWEEN 1000 \$ 2000

NUMBER OF STORIES: 2.0 FOUNDATION: STUCCO VENEER EXT. WALL FABRIC: STUCCO FENESTRATION: 6 OVER 1 PLAIN SURROUND ROOF TYPE: GABLE CHIMNEYS: PLAIN

DOUBLE HUNG WINDOW

BOTH SIDES INTERIOR

W/ WOOD SHINGLES

RECTANGULAR OPENING

PHOTO NEGATIVE FILE # 02348-11

MAP <INDICATE NORTH>



ADDITIONAL ARCHITECTURAL DESCRIPTION:

PORCH HAS SQUARE POSTS WITH SIMPLE STICK ANGLE BRACES AND SIMPLE CORNICE WITH EXPOSED BEAM ENDS. HOUSE CURRENTLY UNDERGOING RESTORATION.

SMALL LOT 0-10" FROM LOT LINE FENCING GATES/GATE POSTS

SURROUNDING ENVIRONMENT: SCATTERED BLDGS. ADJOINING CANAL VIEWED FROM CANAL

SIGNIFICANCE:

ARCHITECTURAL SIGNIFICANCE: NOTABLE

EXAMPLE OF A VERNACULAR 3 BAY CENTER HALL HOUSE. ORIGINAL INTEGRITY UNCOMPROMISED BY LATER ALTERATIONS. ADDS TO THE 19TH CENTURY AMBIANCE OF THE AREA.

HISTORICAL SIGNIFICANCE: OUTSTANDING

BUILT FOR THE BRIDGETENDER AND HIS FAMILY. BRIDGETENDER'S JOB REQUIRED CONSTANT SUPER-VISION OF THE CANAL AND PASSING BARGES, RAISING THE BRIDGE TO ALLOW PASSAGE OF BOATS.

ORIGINAL USE: RES. LIGHT ZONING: AGRICULTURE PRESENT USE: RES. LIGHT

REGISTER ELIGIBILITY: PART OF DIST.

THREATS TO SITE:

COMMENTS:

REFERENCES: OTLEY & KEILY MAP OF SOMERSET CO. - 1850 LAKE & BEERS MAP OF PHILADELPHIA & TRENTON - 1860 BEERS ATLAS OF SOMERSET CO. - 1873

NEW JERSEY OFFICE OF HISTORIC PRESERVATION HISTORIC SITES INVENTORY # INDIVIDUAL STRUCTURE SURVEY FORM HISTORIC NAME: OLD LIME KILNS 'OCATION: 589 CANAL ROAD COMMON NAME: FURNITURE RESTORATION SHOP MILE 43.70. 2 BLOCK 0059 LOT 00015 MUNICIPALITY/COUNTY: BLACKWELLS MILL, FRANKLIN TWP., SOMERSET CO. USGS QUAD: MONMOUTH JUNCTION UTM REFERENCES: OWNER/ADDRESS: HEINS. HAROLD H ZONE/NORTHING/EASTING MOUNTAINVIEW RD.. BLAWENBURG ------DESCRIPTION STRUCTURES PRESENT: SHED COMMERCIAL BUILDING CONSTRUCTION DATE: 1940 ARCHITECT: UNKNOWN 180510 SOURCE OF DATE: OWNER RECOLLECTION BUILDER: UNKNOWN STYLE: NO STYLE FORM/PLAN TYPE: 5 BAY X 1 BAY RECTANGULAR PLAN UNDER 1000 SF

NUMBER OF STORIES: 1.0 FOUNDATION: STONE EXT. WALL FABRIC: BOARD & BATTEN STONE ASHLAR BOND FENESTRATION: DOUBLE HUNG WINDOW RECTANGULAR OPENING PLAIN SURROUND ROOF TYPE: GABLE CUPOLA W/ ASPHALT SHINGLES

CHIMNEYS:

PHOTO NEGATIVE FILE # 02348-12

ADDITIONAL ARCHITECTURAL DESCRIPTION:



MAP <INDICATE NORTH>

SMALL LOT 30-60" FROM LOT LINE FENCING

SURROUNDING ENVIRONMENT: SCATTERED BLDGS. ACROSS ROAD TO CANAL VIEWED FROM CANAL

SIGNIFICANCE:

HISTORICAL SIGNIFICANCE: NOTABLE

STRUCTURE SITS ON SITE OF M. S. WILLIAMSON'S LIME KILN AND BLACKSMITH'S SHOP AS EVIDENCED BY OTLEY AND KEILY'S MAP OF 1851. AN EARLY INDUSTRY ALONG THE BANKS OF THE CANAL ALTHOUGH IT IS NOT KNOWN IF THE LIME KILNS WERE DIRECTLY RELATED TO THE CANAL.

ORIGINAL USE: COM. HIGHWAY ZONING: AGRICULTURE PRESENT USE: COM. HIGHWAY

REGISTER ELIGIBILITY: PART OF DIST.

THREATS TO SITE:

COMMENTS:

REFERENCES:

HISTORIC NAME: M. AHERN HOUSE	COMMON NAME: SHAFF HOUSE
LOCATION: 18D BLACKWELLS MILLS ROAD	MILE 43.70. 3 BLOCK 0059 LOT 00014
MUNICIPALITY/COUNTY: BLACKWELLS MILL.	FRANKLIN TWP., SOMERSET CO.
USGS QUAD: MONMOUTH JUNCTION	UTM REFERENCES:
OWNER/ADDRESS: SHAFF, EDMUND L. RD 1. BELLE MEAD	ZONE/NORTHING/EASTING
DESCRIPTION	
STRUCTURES PRESENT:SINGLE FAMILY HOUSE	
	W/ OUT BUILDINGS GARAGE SOURCE OF DATE: MAPS
CONSTRUCTION DATE: C. 1850	
CONSTRUCTION DATE: C. 1850	SOURCE OF DATE: MAPS
CONSTRUCTION DATE: C. 1850 Architect: Unknown	SOURCE OF DATE: MAPS Builder: Unknown
CONSTRUCTION DATE: C. 1850 Architect: Unknown	SOURCE OF DATE: MAPS Builder: Unknown Form/Plan Type: 4 Bay x 1 Bay
CONSTRUCTION DATE: C. 1850 ARCHITECT: UNKNOWN STYLE: 19 CENT. VERNACULAR	SOURCE OF DATE: MAPS BUILDER: UNKNOWN FORM/PLAN TYPE: 4 BAY X 1 BAY SYMMETRICAL MASS

NUMBER OF STORIES: 2.D FOUNDATION: STUCCO VENEER EXT. WALL FABRIC: WOOD SHINGLES FENESTRATION: 6 OVER 6 PLAIN SURROUND ROOF TYPE: GABLE

CHIMNEYS:

DOUBLE HUNG WINDOW

RECTANGULAR OPENING

W/ BARGE BOARD LEFT SIDE INTERIOR W/ ASPHALT SHINGLES

PHOTO NEGATIVE FILE # 02348-13

PLAIN

MAP

<INDICATE NORTH>

ADDITIONAL ARCHITECTURAL DESCRIPTION:



SMALL LOT 30-60" FROM LOT LINE

SURROUNDING ENVIRONMENT: SCATTERED BLDGS. AGRICULTURAL VIEWED FROM CANAL

SIGNIFICANCE:

ARCHITECTURAL SIGNIFICANCE: NOTABLE

EXAMPLE OF VERNACULAR 4 BAY SIDE HALL STRUCTURE, RARE ALONG THE CANAL. UNIQUE BARGE BOARD ALONG GABLE END. ORIGINAL INTEGRITY BASICALLY UNCOMPROMISED BY LATER ALTERATIONS. ADDS TO THE 19TH CENTURY AMBIANCE OF THE AREA.

HISTORICAL SIGNIFICANCE: NOTABLE

THIS HOUSE WAS ORIGINALLY A TWO FAMILY TENANT HOUSE FOR THE BLACKWELL FARM (43.53.01).

ORIGINAL USE: RES. LIGHT ZONING: AGRICULTURE PRESENT USE: RES. LIGHT

REGISTER ELIGIBILITY: PART OF DIST.

THREATS TO SITE:

COMMENTS:

REFERENCES: OTLEY & KEILY MAP OF SOMERSET CO. - 1850 LAKE & BEERS MAP OF PHILADELPHIA & TRENTON - 1860 BEERS ATLAS OF SOMERSET CO. - 1873

	C. HEHADD HOUSE	CONNON NAME . DOV	AN HOUSE	
OCATION: 585 CANAL ROAD		COMMON NAME: BRYAN HOUSE MILE 43.70. 4 BLOCK D059 LOT 00016		
UNICIPALITY/C	OUNTY: BLACKWELLS MI	LL. FRANKLIN TWP SO	MERSET CO.	
ISGS QUAD: MON	MOUTH JUNCTION	UTM REFERENCES:		
OWNER/ADDRESS: BRYAN, WILBUR L. RD 1, BELLE MEAD		and succession in the second	ZONE/NORTHING/EASTING	
DESCRIPTION				
STRUCTURES PRE	SENT:SINGLE FAMILY HO	USE		
CONSTRUCTION D	ATE: C. 1873	SOURCE OF DATE: I	APS	
ARCHITECT: UNK	NOWN	BUILDER: UNKNOWN		
STYLE: 19 CENT. VERNACULAR	FORM/PLAN TYPE:	3 BAY X 2 BAY		
			IRREGULAR MASS	
			RECTANGULAR PLAN	
and the second second			SIDE HALL	
			BETWEEN 1000 & 2000	
UMBER OF STOR	IES: 2.0			
FOUNDATION: ST	ONE			
EXT. WALL FABR	IC: CLAPBOARD			
FENESTRATION:	6 OVER 6	DOUBLE HUNG WINDOW	RECTANGULAR OPENING	
	PLAIN SURROUND			
OOF TYPE:	GABLE	W/ ASPHALT SHINGLES		
CHIMNEYS:	DI ATAI	IN CENTER	FRONT	



ADDITIONAL ARCHITECTURAL DESCRIPTION:

THERE ARE A DESCRIPTION OF THE REAL OF THE

LARGE LOT 60-100" FRM LOT LINE FENCING

SURROUNDING ENVIRONMENT: SCATTERED BLDGS. ACROSS ROAD TO CANAL VIEWED FROM CANAL

A REAL PROPERTY OF A REAP

SIGNIFICANCE:

ARCHITECTURAL SIGNIFICANCE: NOTABLE

EXAMPLE OF A VERNACULAR HOUSE. ORIGINAL INTEGRITY PARTIALLY COMPROMISED BY LATER ALTERATIONS. ADDS TO THE 19TH CENTURY AMBIANCE OF THE AREA.

ORIGINAL USE: RES. LIGHT ZONING: AGRICULTURE PRESENT USE: RES. LIGHT

REGISTER ELIGIBILITY: PART OF DIST.

THREATS TO SITE:

COMMENTS:

REFERENCES: BEERS ATLAS OF SOMERSET CO. - 1873

NEW JERSEY OFFICE OF HISTORIC PRESERVATION HISTORIC SITES INVENTORY # INDIVIDUAL STRUCTURE SURVEY FORM -----HISTORIC NAME: COMMON NAME: BRYAN BARN LOCATION: 585 CANAL ROAD MILE 43.70. 5 BLOCK 0059 LOT 00016 MUNICIPALITY/COUNTY: BLACKWELLS MILL, FRANKLIN TWP., SOMERSET CO. UTM REFERENCES: USGS QUAD: MONMOUTH JUNCTION OWNER/ADDRESS: BRYAN, WILBUR L. ZONE/NORTHING/EASTING RD 1. BELLE MEAD DESCRIPTION STRUCTURES PRESENT: BARN CONSTRUCTION DATE: C. 1873 SOURCE OF DATE: OWNER RECOLLECTION ARCHITECT: UNKNOWN BUILDER: UNKNOWN STYLE: VERNACULAR FORM/PLAN TYPE: 3 BAY X 2 BAY RECTANGULAR PLAN

NUMBER OF STORIES: 2.0 FOUNDATION: STONE EXT. WALL FABRIC: BOARD & BATTEN FENESTRATION: 6 OVER 6 PLAIN SURROUND ROOF TYPE: GABLE CHIMNEYS: BOILER FLUE

DOUBLE HUNG WINDOW RECTANGULAR OPENING W/ ASPHALT SHINGLES LEFT SIDE INTERIOR

PHOTO NEGATIVE FILE # 02348-15

MAP <INDICATE NORTH>

BETWEEN 1000 & 2000



ADDITIONAL ARCHITECTURAL DESCRIPTION:

LARGE LOT 0-10" FROM LOT LINE FENCING

SURROUNDING ENVIRONMENT: SCATTERED BLDGS. ACROSS ROAD TO CANAL VIEWED FROM CANAL

SIGNIFICANCE:

ORIGINAL USE: OUT BLDG ZONING: AGRICULTURE PRESENT USE: OUT BLDG

REGISTER ELIGIBILITY: PART OF DIST.

THREATS TO SITE:

COMMENTS:

REFERENCES:

HISTORIC NAME: A. VANDERVEER HOUSE	COMMON NAME: GUNTHER HOUSE
CATION: 543 CANAL ROAD	MALE 43.94. 1 BLOCK 0059 LOT 17.01
MUNICIPALITY/COUNTY: FRANKLIN TWP S	OMERSET CO.
USGS QUAD: MONMOUTH JUNCTION	UTM REFERENCES:
DWNER/ADDRESS: GUNTHER, G. EVERETT RD 1. BELLE MEAD	ZONE/NORTHING/EASTING
DESCRIPTION	
STRUCTURES PRESENT: SINGLE FAMILY HOUSE BARN	AGRICULTURE COMPLEX W/ OUT BUILDINGS
CONSTRUCTION DATE: C. 1800	SOURCE OF DATE: VISUAL
ARCHITECT: UNKNOWN	BUILDER: UNKNOWN
STYLE: 19 CENT. VERNACULAR	FORM/PLAN TYPE: 3 BAY X 2 BAY
W/INFLUENCES OF	W/ TWO WINGS
ITALIANATE	ASYMMETRICAL MASS
	RECTANGULAR PLAN
	OFF-CENTER HALL
	BETWEEN 2000 & 3000

FOUNDATION: ST	ONE			
EXT. WALL FABR	IC: CLAPBOARD			
FENESTRATION:	6 OVER 6 PLAIN SURROUND	DOUBLE HUNG WINDOW SHUTTERS	RECTANGULAR	OPENING
	PLAIN SUKKUUND	SHUTTERS		
ROOF TYPE:	GABLE	W/ SLATE TILES		
CHIMNEYS:	PLAIN	BOTH SIDES INTERIOR		

PHOTO NEGATIVE FILE #

AP <INDICATE NORTH>

RURAL FARM > 100° FRM LOT LINE

SURROUNDING ENVIRONMENT: AGRICULTURAL VIEWED FROM CANAL ACROSS ROAD TO CANAL

SIGNIFICANCE:

ORIGINAL USE: RES. LIGHT ZONING: AGRICULTURE PRESENT USE: RES. LIGHT

REGISTER ELIGIBILITY: PART OF DIST.

THREATS TO SITE:

COMMENTS:

REFERENCES: OTLEY & KEILY MAP OF SOMERSET CO. - 1850 LAKE & BEERS MAP OF PHILADELPHIA & TRENTON - 1860 BEERS ATLAS OF SOMERSET CO. - 1873

HISTORIC NAME:	COMMON NAME:	
LOCATION: 485 CANAL ROAD	MILE 44.40. 1 BLOCK 0059	LOT 00018
MUNICIPALITY/COUNTY: FRANKLIN THP., S	MERSET CO.	
USGS QUAD: MONMOUTH JUNCTION	UTH REFERENCES:	
OWNER/ADDRESS: THOMPSON, W. BRYCE IV 195 NASSAU ST., PRINCET		HING/EASTING
DESCRIPTION		
STRUCTURES PRESENT:SINGLE FAMILY HOUSE BARN	W/ OUT BUILDINGS GARA	GE
CONSTRUCTION DATE: C. 1800	SOURCE OF DATE: VISUAL	
ARCHITECT: UNKNOWN	BUILDER: UNKNOWN	
STYLE: 19 CENT. VERNACULAR	FORM/PLAN TYPE: 4 BAY X	3 BAY
	W/ 1 BA	Y WING
	ASYMMET	RICAL MASS
	RECTANG	ULAR PLAN
	OFF-CEN	TER HALL
	RETWEEN	2000 8 3000

FOUNDATION: STONE	CONCRETE	
EXT. WALL FABRIC: CLAPBOARD	STONE, RANDOM A	SHLAR
FENESTRATION: 6 OVER 6	3 OVER 3	DOUBLE HUNG WINDOW
RECTANGULAR OPEN	ING PLAIN SURROUND	SHUTTERS


R	OOF	TYP	E:	GABLE	
C	HIMN	EYS	:	CORBELLED	

W/ WOOD SHINGLES

BOTH SIDES INTERIOR

NEGATIVE FILE # 02348-16 PHOTO

<INDICATE NORTH> MAP



ADDITIONAL ARCHITECTURAL DESCRIPTION:

HOUSE BUILT INTO SIDE OF HILL, THUS EXPOSING THE BASEMENT LEVEL ON THE FRONT. ENTRANCE TO HOUSE IS ON BASEMENT LEVEL THROUGH DUTCH DOORS. UPPER PART OF THE DOOR HAS TWO ELIPTICAL WINDOWS. ACCORDING TO LOCAL TRADITION THE BASEMENT DATES FROM THE MID 18TH CENTURY ALTHOUGH THE UPPER PORTION APPEARS TO DATE FROM THE MID 1830'S. THIRD STORY WINDOWS ARE HALF THE SIZE OF THOSE ON THE FIRST AND SECOND FLOORS. WING ADDED TO SIDE c. 1940 AND COVERS AN OLD COAL BIN.

RURAL FARM 60-100" FRM LOT LINE

SURROUNDING ENVIRONMENT: SCATTERED BLDGS. AGRICULTURAL ACROSS ROAD TO CANAL NOT SEEN FROM CANAL

SIGNIFICANCE:

ARCHITECTURAL SIGNIFICANCE: NOTABLE

EXAMPLE OF VERNACULAR 4 BAY 2 ROOM STRUCTURE COMMON ALONG THE CANAL. ORIGINAL INTEGRITY BASICALLY UNCOMPROMISED BY LATER ALTERATIONS. ADDS TO THE 19TH CENTURY RURAL AMBIANCE OF THE AREA.

ORIGINAL USE: RES. LIGHT ZONING: AGRICULTURE PRESENT USE: INSTIT. -ED.

REGISTER ELIGIBILITY:

THREATS TO SITE:

COMMENTS:

REFERENCES: OTLEY & KEILY MAP OF SOMERSET CO. - 1850 LAKE & BEERS MAP OF PHILADELPHIA & TRENTON - 1860 BEERS ATLAS OF SOMERSET CO. - 1873

HISTORIC NAME: J.W. WYCKOFF HOUSE LOCATION: 459 CANAL ROAD MUNICIPALITY/COUNTY: FRANKLIN TWP., SOMERSET CO. USGS QUAD: MONMOUTH JUNCTION 100 WALL ST., NEW YORK, NY DESCRIPTION STRUCTURES PRESENT:SINGLE FAMILY HOUSE W/ OUT BUILDINGS GARAGE CONSTRUCTION DATE: C. 1850 SURCE OF DATE: MAPS BUILDER: UNKNOWN STYLE: ASTYLAR NUMBER OF STORIES: 2.0 FOUNDATION: CONCRETE EXT. WALL FABRIC: ALUMINUM FENESTRATION: 6 OVER 6 DUBLE HUNG WINDOW RECTANGULAR OPENING FLAIN SURROUND ROOF TYPE: GABLE CONSTRUCTION DATES CORBELLED NUMBER OF STORIES: 2.0 FOUNDATION: CONCRETE EXT. WALL FABRIC: ALUMINUM FLAIN SURROUND ROOF TYPE: GABLE CORDELLED NUMBER OF SCORELLED NUMBER OF STORIES: CORBELLED NUMBER OF STORIES: CORBELLED		KULTUKE SUKVET FURM		
MUNICIPALITY/COUNTY: FRANKLIN TWP., SOMERSET CO. USGS QUAD: MONMOUTH JUNCTION UTM REFERENCES: OWNER/ADDRESS: FORBES, WENDELL ZONE/NORTHING/EASTING 100 WALL \$T., NEW YORK, NY DESCRIPTION STRUCTURES PRESENT:SINGLE FAMILY HOUSE W/ OUT BUILDINGS GARAGE CONSTRUCTION DATE: C. 1850 SOURCE OF DATE: MAPS ARCHITECT: UNKNOWN BUILDER: UNKNOWN STYLE: ASTYLAR FORM/PLAN TYPE: 6 BAY X 2 BAY ASYMMETRICAL MASS IRREGULAR PLAN OFF-CENTER HALL BETWEEN 2000 & 3000 NUMBER OF STORIES: 2.0 FOUNDATION: CONCRETE EXT. WALL FABRIC: ALUMINUM FENESTRATION: 6 OVER 6 DOUBLE HUNG WINDOW RECTANGULAR OPENING PLAIN SURROUND SHUTTERS ROOF TYPE: GABLE W/ FLUSH OVERHANG W/ ASPHALT SHINGLES		J.W. WYCKOFF HOUSE	COMMON NAME: FORF	BES HOUSE
NUNICIPALITY/COUNTY: FRANKLIN TWP., SOMERSET CO. USGS QUAD: MONMOUTH JUNCTION UTM REFERENCES: DWNER/ADDRESS: FORBES, WENDELL ZONE/NORTHING/EASTING 100 WALL \$T., NEW YORK, NY DESCRIPTION STRUCTURES PRESENT:SINGLE FAMILY HOUSE W/ OUT BUILDINGS GARAGE CONSTRUCTION DATE: C. 1850 SOURCE OF DATE: MAPS BUILDER: UNKNOWN STYLE: ASTYLAR FORM/PLAN TYPE: 6 BAY X 2 BAY ASYMMETRICAL MASS IRREGULAR PLAN OFF-CENTER HALL BETWEEN 2000 & 3000 NUMBER OF STORIES: 2.0 FOUNDATION: CONCRETE EXT. WALL FABRIC: ALUMINUM FENESTRATION: 6 OVER 6 PLAIN SURROUND SHUTTERS ROOF TYPE: GABLE W/ FLUSH OVERHANG W/ ASPHALT SHINGLES	OCATION: 459	CANAL ROAD		JCK 0059 LOT 00002
USGS QUAD: MONMOUTH JUNCTION DWNER/ADDRESS: FORBES, WENDELL 100 WALL \$T., NEW YORK, NY DESCRIPTION STRUCTURES PRESENT:SINGLE FAMILY HOUSE W/ OUT BUILDINGS GARAGE CONSTRUCTION DATE: C. 1850 SOURCE OF DATE: MAPS BUILDER: UNKNOWN STYLE: ASTYLAR NUMBER OF STORIES: 2.0 FOUNDATION: CONCRETE EXT. WALL FABRIC: ALUMINUM FENESTRATION: 6 OVER 6 PLAIN SURROUND ROOF TYPE: GABLE DUT REFERENCES: ZONE/NORTHING/EASTING W/ ASPHALT SHINGLES	UNICIPALITY/	COUNTY: FRANKLIN THP.	SOMERSET CO.	
DUNNER/ADDRESS: FORBES, WENDELL 20NE/NORTHING/EASTING 100 WALL \$T., NEW YORK, NY 100 WALL \$T., NEW YORK, NY DESCRIPTION STRUCTURES PRESENT:SINGLE FAMILY HOUSE W/ OUT BUILDINGS GARAGE CONSTRUCTION DATE: C. 1850 SOURCE OF DATE: MAPS ARCHITECT: UNKNOWN BUILDER: UNKNOWN STYLE: ASTYLAR FORM/PLAN TYPE: NUMBER OF STORIES: 2.0 FORM/PLAN TYPE: FOUNDATION: CONCRETE EXT. WALL FABRIC: ALUMINUM FENESTRATION: 6 OVER 6 DUBLE HUNG WINDOW RECTANGULAR OPENING PLAIN SURROUND SHUTTERS ROOF TYPE: GABLE	ISGS QUAD: MOI	MOUTH JUNCTION	UTM REFERENCES:	
DESCRIPTION STRUCTURES PRESENT:SINGLE FAMILY HOUSE W/ OUT BUILDINGS GARAGE CONSTRUCTION DATE: C. 1850 ARCHITECT: UNKNOWN STYLE: ASTYLAR NUMBER OF STORIES: 2.0 FOUNDATION: CONCRETE EXT. WALL FABRIC: ALUMINUM FENESTRATION: 6 OVER 6 DUBLE HUNG WINDOW PLAIN SURROUND ROOF TYPE: GABLE W/ FLUSH OVERHANG W/ ASPHALT SHINGLES	WNER/ADDRESS:	: FORBES, WENDELL	4	LONE/NORTHING/EASTING
STRUCTURES PRESENT:SINGLE FAMILY HOUSE W/ OUT BUILDINGS GARAGE CONSTRUCTION DATE: C. 1850 ARCHITECT: UNKNOWN STYLE: ASTYLAR NUMBER OF STORIES: 2.0 FOUNDATION: CONCRETE EXT. WALL FABRIC: ALUMINUM FENESTRATION: 6 OVER 6 DUBLE HUNG WINDOW RECTANGULAR OPENING PLAIN SURROUND SHUTTERS ROOF TYPE: GABLE NUMBER OF STORIES: 4400000000000000000000000000000000000		100 WALL ST., NEW YO	IRK . NY	
STRUCTURES PRESENT: SINGLE FAMILY HOUSE W/ OUT BUILDINGS GARAGE CONSTRUCTION DATE: C. 1850 ARCHITECT: UNKNOWN STYLE: ASTYLAR STYLE: ASTYLAR NUMBER OF STORIES: 2.0 FOUNDATION: CONCRETE EXT. WALL FABRIC: ALUMINUM FENESTRATION: 6 OVER 6 PLAIN SURROUND ROOF TYPE: GABLE SOURCE OF DATE: MAPS SOURCE OF DATE: MAPS BUILDER: UNKNOWN FORM/PLAN TYPE: 6 BAY X 2 BAY ASYMMETRICAL MASS IRREGULAR PLAN OFF-CENTER HALL BETWEEN 2000 & 3000 NUMBER OF STORIES: 2.0 FOUNDATION: CONCRETE EXT. WALL FABRIC: ALUMINUM FENESTRATION: 6 OVER 6 DOUBLE HUNG WINDOW RECTANGULAR OPENING PLAIN SURROUND SHUTTERS ROOF TYPE: GABLE W/ FLUSH OVERHANG W/ ASPHALT SHINGLES				
CONSTRUCTION DATE: C. 1850 ARCHITECT: UNKNOWN STYLE: ASTYLAR STYLE: ASTYLAR NUMBER OF STORIES: 2.0 FOUNDATION: CONCRETE EXT. WALL FABRIC: ALUMINUM FENESTRATION: 6 OVER 6 PLAIN SURROUND ROOF TYPE: GABLE SOURCE OF DATE: MAPS BUILDER: UNKNOWN FORM/PLAN TYPE: FORM FORM/PLAN TYPE: FORM FORM/PLAN TYPE: FORM FORM/PLAN TYPE: FORM FORM/PLAN TYPE: FORM FORM/PLAN TYPE: FORM FORM FORM/PLAN TYPE: FORM				
ARCHITECT: UNKNOWN STYLE: ASTYLAR STYLE: ASTYLE: ASTYLAR STYLE: ASTYLAR STYLE: ASTYLE: AST				
STYLE: ASTYLAR STYLE: ASTYLAR FORM/PLAN TYPE: 6 BAY X 2 BAY ASYMMETRICAL MASS IRREGULAR PLAN OFF-CENTER HALL BETWEEN 2000 & 3000 NUMBER OF STORIES: 2.0 FOUNDATION: CONCRETE EXT. WALL FABRIC: ALUMINUM FENESTRATION: 6 OVER 6 PLAIN SURROUND PLAIN SURROUND SHUTTERS ROOF TYPE: GABLE W/ FLUSH OVERHANG W/ ASPHALT SHINGLES				
ASYMMETRICAL MASS IRREGULAR PLAN OFF-CENTER HALL BETWEEN 2000 & 3000 FOUNDATION: CONCRETE EXT. WALL FABRIC: ALUMINUM FENESTRATION: 6 OVER 6 PLAIN SURROUND PLAIN SURROUND ROOF TYPE: GABLE W/ FLUSH OVERHANG W/ ASPHALT SHINGLES				
IRREGULAR PLAN OFF-CENTER HALL BETWEEN 2000 & 3000 FOUNDATION: CONCRETE EXT. WALL FABRIC: ALUMINUM FENESTRATION: 6 OVER 6 DOUBLE HUNG WINDOW RECTANGULAR OPENING PLAIN SURROUND SHUTTERS ROOF TYPE: GABLE W/ FLUSH OVERHANG W/ ASPHALT SHINGLES				
NUMBER OF STORIES: 2.0 FOUNDATION: CONCRETE EXT. WALL FABRIC: ALUMINUM FENESTRATION: 6 OVER 6 DOUBLE HUNG WINDOW RECTANGULAR OPENING PLAIN SURROUND SHUTTERS ROOF TYPE: GABLE W/ FLUSH OVERHANG W/ ASPHALT SHINGLES				
NUMBER OF STORIES: 2.0 FOUNDATION: CONCRETE EXT. WALL FABRIC: ALUMINUM FENESTRATION: 6 OVER 6 DOUBLE HUNG WINDOW RECTANGULAR OPENING PLAIN SURROUND ROOF TYPE: GABLE W/ FLUSH OVERHANG W/ ASPHALT SHINGLES		6.6.64		OFF-CENTER HALL
FOUNDATION: CONCRETE EXT. WALL FABRIC: ALUMINUM FENESTRATION: 6 OVER 6 DOUBLE HUNG WINDOW RECTANGULAR OPENING PLAIN SURROUND SHUTTERS ROOF TYPE: GABLE W/ FLUSH OVERHANG W/ ASPHALT SHINGLES				BETWEEN 2000 & 3000
FOUNDATION: CONCRETE EXT. WALL FABRIC: ALUMINUM FENESTRATION: 6 OVER 6 DOUBLE HUNG WINDOW RECTANGULAR OPENING PLAIN SURROUND SHUTTERS ROOF TYPE: GABLE W/ FLUSH OVERHANG W/ ASPHALT SHINGLES				
EXT. WALL FABRIC: ALUMINUM FENESTRATION: 6 OVER 6 DOUBLE HUNG WINDOW RECTANGULAR OPENING PLAIN SURROUND SHUTTERS ROOF TYPE: GABLE W/ FLUSH OVERHANG W/ ASPHALT SHINGLES				
FENESTRATION: 6 OVER 6 DOUBLE HUNG WINDOW RECTANGULAR OPENING PLAIN SURROUND SHUTTERS ROOF TYPE: GABLE W/ FLUSH OVERHANG W/ ASPHALT SHINGLES				
PLAIN SURROUND SHUTTERS ROOF TYPE: GABLE W/ FLUSH OVERHANG W/ ASPHALT SHINGLES			DOUBLE HUNG WINDOW	RECTANGULAR OPENING
KUUF TIPE: GADLE W/ FLUSH VVERHANG W/ ASPHALI SHINGLE:				ALUTATION DE LE CONTRACTOR
CHIMNEYS: CORBELLED IN CENTER	COUP TIPE:	BADLE	W/ FLUSH OVERHANG	W/ ASPHALT SHINGLES
	HIMNEYS:	CORBELLED	IN CENTER	
	PHOTO NEGAT	TIVE FILE # 02348-19	MAP	<indicate north=""></indicate>



ADDITIONAL ARCHITECTURAL DESCRIPTION:

HOUSE HAS HAD MANY ADDITIONS OVER THE YEARS. HOWEVER, AS IT CURRENTLY IS SIDED IN ALUMINUM IT IS IMPOSSIBLE TO TELL FROM THE EXTERIOR WHAT IS THE ORIGINAL STRUCTURE AND WHAT ARE THE SUBSEQUENT ADDITIONS.

LARGE LOT > 100° FRM LOT LINE PAVING RETAINING WALLS SWIMMING POOL

SURROUNDING ENVIRONMENT: AGRICULTURAL ACROSS ROAD TO CANAL NOT SEEN FROM CANAL

SIGNIFICANCE:

ARCHITECTURAL SIGNIFICANCE: NONE

ORIGINAL INTEGRITY COMPROMISED BY LATER ALTERATIONS.

ORIGINAL USE: RES. LIGHT ZONING: AGRICULTURE PRESENT USE: RES. LIGHT

REGISTER ELIGIBILITY:

THREATS TO SITE:

COMMENTS:

REFERENCES: OTLEY & KEILY MAP OF SOMERSET CO. - 1850 LAKE & BEERS MAP OF PHILADELPHIA & TRENTON - 1860 BEERS ATLAS OF SOMERSET CO. - 1873

HISTORIC NAME: P.W. WYCKOFF HOUSE		
CATION: 157 GROUSER DRIVE	MILE 44.89. 1 BLC	CK 0059 LOT 00003
MUNICIPALITY/COUNTY: FRANKLIN THP., S	OMERSET CO.	
USGS QUAD: MONMOUTH JUNCTION	UTH REFERENCES:	
OWNER/ADDRESS: ELVERHIGH, INC.	2	ONE/NORTHING/EASTING
230 MUNRO BLVD., VALLEY	STREAM, NY	
DESCRIPTION		
STRUCTURES PRESENT:SINGLE FAMILY HOUSE	NI OUT BUILDINGS	GARAGE
TENANT HOUSE	ar out buildings	GARAGE
CONSTRUCTION DATE: C. 1850	SOURCE OF DATE: N	TSUAL
ARCHITECT: UNKNOWN	BUILDER: UNKNOWN	
STYLE: ITALIAN REVIVAL	FORM/PLAN TYPE:	
every respective where the first of the	The rest of the second	W/ 3 BAY WING
		ASYMMETRICAL MASS
		RECTANGULAR PLAN
		CENTER HALL
		BETWEEN 2000 \$ 3000
NUMBER OF STORIES: 2.5		
FOUNDATION: BRICK		
EXT. WALL FABRIC: CLAPBOARD		
	OUBLE HUNG WINDOW	CASENENT NINDON
	LAIN SURROUND	

POOF TYPE:	GABLE	W/ BRACKETS	W/	DENTILED	CORNICE
	W/ SLATE TILES				
LHIMNEYS:	CORBELLED	RIGHT SIDE INTERIOR			

·

MAP

<INDICATE NORTH>

PHOTO NEGATIVE FILE # 02348-22



DDITIONAL ARCHITECTURAL DESCRIPTION:

PROJECTING CENTER BAY ON FRONT OF HOUSE HAS ENTRANCE WITH DOUBLE DOORS AND TWO PANE TRANSOM. ON SECOND FLOOR CENTER BAY HAS PAIRED ONE OVER ONE DOUBLE HUNG WINDOWS. FRONT PORCH HAS SQUARE POSTS WITH SIMPLE CORNICE. ONE BAY REAR PORCH HAS SQUARE POSTS, ARCHED KNEE BRACES AND BRACKETS. THE REAR ENTRANCE HAS DOUBLE DOORS AND A TWO PANE TRANSOM. REAR ELEVATION OF HOUSE HAS A GABLE OVER CENTER BAY WITH A ROUND HEADED TWO OVER TWO WINDOW GABLE FNDS OF HOUSE HAVE TWO ROUND HEADED TWO OVER TWO WINDOWS. BAY

RURAL FARM > 100' FRM LOT LINE VIEW

SURROUNDING ENVIRONMENT: RURAL/OPEN SPACE AGRICULTURAL ACROSS ROAD TO CANAL NOT SEEN FROM CANAL

SIGNIFICANCE:

ARCHITECTURAL SIGNIFICANCE: SIGNIFICANT

EXAMPLE OF AN EARLY VERNACULAR FARMHOUSE WHICH HAS BEEN ADDED TO OVER THE YEARS AS FAMILY AND SOCIAL NEEDS CHANGED. THE 5 BAY CENTER HALL SECTION IS AN EXCELLENT EXAMPLE OF THE ITALIAN VILLA STYLE POPULAR AFTER THE CIVIL WAR. EXCELLENT DETAILING ALONG BRACKETED CORNICE. 19TH CENTURY INTEGRITY HAS ONLY BEEN PARTIALLY COMPROMISED BY LATER ALTERATIONS. NEVERTHELESS THE HOUSE ADDS GREATLY TO THE 19TH CENTURY AMBIANCE OF THE AREA.

LOCAL RESIDENTS STATE THE HOUSE IS KNOWN AS A "WHEAT HOUSE", BUILT SHORTLY AFTER THE CIVIL WAR ON THE PROFITS MADE BY FARMERS SELLING WHEAT TO THE UNION ARMY.

ORIGINAL USE: RES. LIGHT PRESENT USE: RES. LIGHT ZONING: AGRICULTURE

REGISTER ELIGIBILITY: YES

THREATS TO SITE:

WINDOW ON LEFT SIDE OF FIRST FLOOR HAS ORIGINAL WINDOWS AND BRACKETED CORNICE. THE REMAINING WINDOWS ON THE MAIN SECTION OF THE HOUSE HAVE BEEN ALTERED TO CASEMENT WINDOWS SOME OF WHICH HAVE STAINED GLASS. MIDDLE SECTION, TO RIGHT OF MAIN PART OF HOUSE, APPEARS TO BE OLDEST. IT MAY BE THE ORIGINAL FARM HOUSE AND HAS SMALL THREE OVER THREE DOUBLE HUNG WONDOWS ON SECOND FLOOR. ADDITION TO FAR RIGHT DATES FROM c.1950.

REFERENCES: OTLEY & KEILY MAP OF SOMERSET CO. - 1850 LAKE & BEERS MAP OF PHILADELPHIA & TRENTON - 1860 BEERS ATLAS OF SOMERSET CO. - 1873

NEW JERSEY OFFICE OF HISTORIC PRESERVATION HISTORIC SITES INVENTORY # INDIVIDUAL STRUCTURE SURVEY FORM ------HISTORIC NAME: COMMON NAME: NORQUIST HOUSE CATION: 431 CANAL ROAD MILE 44.89. 2 BLOCK 0059 LOT 00001 MUNICIPALITY/COUNTY: FRANKLIN THP., SOMERSET CO. USGS QUAD: MONMOUTH JUNCTION UTM REFERENCES: OWNER/ADDRESS: NORQUIST. HELEN JORDAHL ZONE/NORTHING/EASTING E. MILLSTONE ------------DESCRIPTION STRUCTURES PRESENT: SINGLE FAMILY HOUSE SOURCE OF DATE: VISUAL CONSTRUCTION DATE: C. 1970 ARCHITECT: UNKNOWN BUILDER: UNKNOWN STYLE: 20 CENT. DEVELOPER FORM/PLAN TYPE: FOUNDATION: EXT. WALL FABRIC: FENESTRATION: ROOF TYPE: CHIMNEYS:

PHOTO NEGATIVE FILE # 02348-23

MAP

<INDICATE NORTH>



ADDITIONAL ARCHITECTURAL DESCRIPTION:

SURROUNDING ENVIRONMENT: WOODLAND AGRICULTURAL ACROSS ROAD TO CANAL NOT SEEN FROM CANAL

SIGNIFICANCE:

ORIGINAL USE: RES. LIGHT ZONING: AGRICULTURE PRESENT USE: RES. LIGHT

REGISTER ELIGIBILITY: PART OF DIST.

THREATS TO SITE:

COMMENTS:

REFERENCES:

RECORDED BY: STEVEN BAUER & DAVID GIBSON DATE: 1979 - 1980

ORGANIZATION: DELAWARE & RARITAN CANAL COMMISSION

INDIVIDUAL STRUCTURE SURVEY	IC PRESERVATION HISTORIC SITES INVENTORY # FORM
	HOUSE COMMON NAME: PETERSON HOUSE MILE 44.89. 4 BLOCK 0073 LOT 00001
MUNICIPALITY/COUNTY: FRANKI	LIN THP., SOMERSET CO.
USGS QUAD: MONMOUTH JUNCTION	
OWNER/ADDRESS: PETERSON, RD 1, BELLE	ZONE/NORTHING/EASTING
DESCRIPTION	
	MILY HOUSE W/ OUT BUILDINGS GARAGE
CONSTRUCTION DATE: C. 1850	SOURCE OF DATE: MAPS
ARCHITECT: UNKNOWN	BUILDER: UNKNOWN
STYLE: 19 CENT. VERNACULAR	FORM/PLAN TYPE: 5 BAY X 3 BAY
W/INFLUENCES OF	W/ 2 BAY WING
POINTED	SYMMETRICAL MASS
ITALIANATE	RECTANGULAR PLAN
	CENTER HALL
en e	BETWEEN 1000 & 2000
NUMBER OF STORIES: 1.5	
FOUNDATION: STONE	CONCRETE
EXT. WALL FABRIC: CLAPBOARD	
FENESTRATION: 6 OVER 6	DOUBLE HUNG WINDOW RECTANGULAR OPENING
PLAIN SURROUM	ND SHUTTERS
ROOF TYPE: GABLE W/ ASPHALT SH	W/ PAIRED BRACKETS GABLE DORMER AINGLES

IIMNEYS:

NEGATIVE FILE # 02348-24

CORBELLED

<INDICATE NORTH>

BOTH SIDES INTERIOR



DITIONAL ARCHITECTURAL DESCRIPTION:

FRONT ELEVATION HAS TWO WALL DORMERS WITH STEEP GABLE ROOFS. REAR ELEVATION HAS ONE WALL DORMER. ADDITION TO LEFT DATES FROM c. 1950.

RURAL FARM > 100' FRM LOT LINE FENCING

SURROUNDING ENVIRONMENT: WOODLAND ACROSS ROAD TO CANAL VIEWED FROM CANAL

SIGNIFICANCE:

ARCHITECTURAL SIGNIFICANCE: SIGNIFICANT

EXAMPLE OF VERNACULAR 5 BAY CENTER HOUSE WITH WALL DORMER WINDOWS, A PHENOMENON RARE ALONG THE CANAL. ORIGINAL INTEGRITY UNCOMPROMISED BY LATER ALTERATIONS. ADDS TO THE 19TH CENTURY AMBIANCE OF THE AREA.

Dakstore on hause - says 1757 C

ORIGINAL USE: RES. LIGHT ZONING: AGRICULTURE

PRESENT USE: RES. LIGHT

REGISTER ELIGIBILITY:

THREATS TO SITE:

COMMENTS:

REFERENCES: OTLEY & KEILY MAP OF SOMERSET CO. - 1850 LAKE & BEERS MAP OF PHILADELPHIA & TRENTON - 1860 BEERS ATLAS OF SOMERSET CO. - 1873