		S DEPARTMENT OF TH TIONAL PARK SERVICE		fst	New Jerse	У	×		
	NATIONAL REG	SISTER OF HISTO	RIC PLAC		Hunterden			N :	TH
	INVENTOR	RY - NOMINATION	N FORM		FOR NPS US			2	04
	(Tupo all entries	s - complete applica	able section		TRY DATE	1 5 197	4	4	
1	NAME			<u> </u>	FEB	- 0 101	•	2	N
	COMMON:				* .		3	2	
	Locktown Bap	tist Church	and Cemet	eryo				57	5
	AND/OR HISTORIC:							2	1
2.	STREET AND NUMBER: No Locktown-Stu	geonville Roa	ads		· · · · · · · · · · · · · · · · · · ·			M448136	~~~~~~~~~~~~~~~~~~~~~~~~~~~~~~~~~~~~~~~
	CITY OR TOWN: Stoc Looktown (De	laware Twp.)	κ.	13th - J	oseph Marazit	i			
	New Jersey		CODE	COUNTY: Hunt	erdon		CODE 019		
	CLASSIFICATION						I		
Ś	CATEGORY (Check One)	OW	NERSHIP		STATUS		SIBLE PUBLIC		
z o	🗍 District 🕱 Building		ublic Acquisiti In Proc		Occupied	Yes:	ricted		
_	Site Structure	🔀 Private 🗋 Both	E Being		Unoccupied Preservation work		stricted		
⊢					in progress	X No			
<i>/ \</i>							2	1	
0	PRESENT USE (Check One or	More as Appropriate)						4	
5	Agricultural G	overnment 🗌 I		. [Comme			
	Agricultural G .Commercial In	overnment 🗌 I ndustrial 🗌 I	Private Reside] Transportation] Other <i>(Specity)</i>	Used	in-		
T R U	Agricultural G .Commercial In Educational M	ilitary				Used frequ		1	
S T R U	Agricultural G Commercial II Educational M Entertainment M	Government Industrial Vilitary	Private Reside Religious			Used frequ	in- uentl;	1	
IN STRU	Agricultural G Commercial III Educational M Entertainment M OWNER OF PROPERTY OWNER'S NAME:	Government Industrial Vilitary	Private Reside Religious Scientific	nce		Used frequ	in- uently servi	es o	
S T R U	Agricultural G Commercial II Educational M Entertainment M OWNER OF PROPERTY OWNER'S NAME: Amorican Bapti STREET AND NUMBER:	iovernment ndustrial lilitary X luseum S .st. Churches of	Private Reside Religious Scientific	nce		Used frequ	in- uently servio	1	
E E IN S T R U	Agricultural G Commercial III Educational M Entertainment M OWNER OF PROPERTY OWNER'S NAME:	iovernment ndustrial lilitary X luseum S .st. Churches of	Private Reside Religious Scientific	nce		Used frequ for	in- uently servio	STATE	
SEE IN STRU	Agricultural G Agricultural G Commercial II Educational M Entertainment M OWNER OF PROPERTY OWNER'S NAME: <u>American Bapti</u> STREET AND NUMBER: <u>161 Freeway Dr</u> City or town: East Orange	iovernment ndustrial lilitary X luseum S .st Churches of rive, East	Private Reside Religious Scientific	nce		Used freq for	in- uently servio	STATE.	
SEE IN STRU	Agricultural G Commercial II Educational M Entertainment M OWNER OF PROPERTY OWNER'S NAME: <u>American Bapti</u> STREET AND NUMBER: <u>161 Freeway Dr</u> City or town: East Orange LOCATION OF LEGAL DES	iovernment ndustrial lilitary IX luseum S .st Churches of rive, East CRIPTION	Private Reside Religious Scientific	nce	Other (Specify)	Used freq for	in- uentl; servio	S STATE CO	
SEE IN STRU	Agricultural G Commercial II Educational M Entertainment M OWNER OF PROPERTY OWNER'S NAME: American Bapti STREET AND NUMBER: 161 Freeway Dr CITY OR TOWN: East Orange LOCATION OF LEGAL DES COURTHOUSE, REGISTRY OF	cription covernment ndustrial lilitary x luseum crive, East cription deeds, etc:	Private Reside Religious Scientific	nce	Other (Specify)	Used freq for	in- uentl; servio	S STATE CO	
SEE IN STRU	Agricultural G Commercial II Educational M Entertainment M OWNER OF PROPERTY OWNER'S NAME: <u>American Bapti</u> STREET AND NUMBER: <u>161 Freeway Dr</u> City or town: East Orange LOCATION OF LEGAL DES	cription covernment ndustrial lilitary x luseum crive, East cription deeds, etc:	Private Reside Religious Scientific	nce	Other (Specify)	Used freq for	in- uentl; servio	S STATE CO	
SEE IN STRU	Agricultural G Agricultural G Commercial II Educational M Entertainment M OWNER OF PROPERTY OWNER'S NAME: <u>American Bapti</u> STREET AND NUMBER: <u>161 Freeway Dr</u> CITY OR TOWN: <u>East Orange</u> LOCATION OF LEGAL DES COURTHOUSE, REGISTRY OF Hall of Reco	cription covernment ndustrial lilitary x luseum crive, East cription deeds, etc:	Private Reside Religious Scientific	nce	Other (Specify)	Used frequ for	in- uentl; servio	S STATE CO	
SEE IN STRU	Agricultural G Agricultural G Commercial II Educational II Educational II Entertainment II OWNER OF PROPERTY OWNER'S NAME: <u>American Bapti</u> STREET AND NUMBER: <u>161 Freeway Dr</u> CITY OR TOWN: <u>East Orange</u> LOCATION OF LEGAL DES COURTHOUSE, REGISTRY OF <u>Hall of Reco</u> STREET AND NUMBER:	cription covernment ndustrial lilitary x luseum crive, East cription deeds, etc:	Private Reside Religious Scientific	STATE: New	Other (Specify)	Used frequ for	in- uently servio	S STATE C	
SEEINSTRU	Agricultural G Commercial II Educational II Educational II Entertainment II OWNER OF PROPERTY OWNER'S NAME: <u>American Bapti</u> STREET AND NUMBER: <u>161 Freeway Dr</u> CITY OR TOWN: <u>East Orange</u> LOCATION OF LEGAL DES COURTHOUSE, REGISTRY OF <u>Hall of Reco</u> STREET AND NUMBER: CITY OR TOWN: Flemington	iovernment industrial lilitary IX luseum S .st Churches of rive, East CRIPTION DEEDS, ETC: rds	Private Reside Religious Scientific	STATE: New	Other (Specify)	Used frequ for	in- uently servio	S STATE COUNTY:	
SEEINSTRU	Agricultural G Agricultural G Commercial II Educational IM Entertainment IM OWNER OF PROPERTY OWNER'S NAME: <u>American Bapti</u> STREET AND NUMBER: <u>161 Freeway Dr</u> CITY OR TOWN: <u>East Orange</u> LOCATION OF LEGAL DES COURTHOUSE, REGISTRY OF <u>Hall of Reco</u> STREET AND NUMBER: CITY OR TOWN: <u>Flemington</u> REPRESENTATION IN EXIS TITLE OF SURVEY:	iovernment industrial ilitary IX iuseum S .st Churches of rive, East CRIPTION DEEDS, ETC: rds TING SURVEYS	Private Reside Religious Scientific New Jers	STATE: New	Jersey	Used frequ for	in- uently servio	S STATE COUNTY:	
SEEINSTRU	Agricultural G Agricultural G Commercial II Educational II Educational II Entertainment II OWNER OF PROPERTY OWNER'S NAME: <u>American Bapti</u> STREET AND NUMBER: <u>161 Freeway Dr</u> CITY OR TOWN: East Orange LOCATION OF LEGAL DES COURTHOUSE, REGISTRY OF <u>Hall of Reco</u> STREET AND NUMBER: CITY OR TOWN: Flemington REPRESENTATION IN EXIS TITLE OF SURVEY: <u>New Jersey H</u> DATE OF SURVEY: 1	iovernment industrial ilitary I luseum S .st Churches of rive, East CRIPTION DEEDS, ETC: rds .TING SURVEYS [istoric Site 973	Private Reside Religious Scientific New Jers	STATE: New	Jersey Jersey 03.1)		in- uentl; servio	S STATE COUNTY: ENTRY	
SEEINSTRU	Agricultural G Agricultural G Commercial II Educational M Entertainment M OWNER OF PROPERTY OWNER'S NAME: <u>American Bapti</u> STREET AND NUMBER: <u>161 Freeway Dr</u> City or town: <u>East Orange</u> LOCATION OF LEGAL DES COURTHOUSE, REGISTRY OF <u>Hall of Reco</u> STREET AND NUMBER: CITY OR TOWN: <u>Flemington</u> <u>REPRESENTATION IN EXIS</u> TITLE OF SURVEY: <u>New Jersey H</u> DATE OF SURVEY: <u>1</u> DEPOSITORY FOR SURVEY F	iovernment industrial ilitary IX luseum S .st Churches of rive, East CRIPTION DEEDS, ETC: rds TING SURVEYS [istoric Site 073 EcoRps:	Private Reside Religious Scientific New Jers	STATE: New	Jersey Jersey 03.1)		in- uentl; servio	S STATE COUNTY: ENTRY NUMB	ľ
SEEINSTRU	Agricultural G Agricultural G Commercial II Educational II Educational II Entertainment II OWNER OF PROPERTY OWNER'S NAME: <u>American Bapti</u> STREET AND NUMBER: <u>161 Freeway Dr</u> CITY OR TOWN: East Orange LOCATION OF LEGAL DES COURTHOUSE, REGISTRY OF <u>Hall of Reco</u> STREET AND NUMBER: CITY OR TOWN: Flemington REPRESENTATION IN EXIS TITLE OF SURVEY: <u>New Jersey H</u> DATE OF SURVEY: 1	iovernment industrial ilitary IX luseum S .st Churches of rive, East CRIPTION DEEDS, ETC: rds TING SURVEYS [istoric Site 073 EcoRps:	Private Reside Religious Scientific New Jers	STATE: New	Jersey Jersey 03.1) REC		in- uentl; servio	S STATE COUNTY: ENTRY NUMBER	
SEEINSTRU	Agricultural G Agricultural G Commercial II Educational IM Entertainment IM OWNER OF PROPERTY OWNER'S NAME: <u>American Bapti</u> STREET AND NUMBER: <u>161 Freeway Dr</u> City or town: <u>East Orange</u> LOCATION OF LEGAL DES COURTHOUSE, REGISTRY OF <u>Hall of Reco</u> STREET AND NUMBER: CITY OR TOWN: <u>Flemington</u> <u>REPRESENTATION IN EXIS</u> TITLE OF SURVEY: <u>New Jersey H</u> DATE OF SURVEY: <u>Post Office</u>	iovernment industrial ilitary IX luseum S .st Churches of rive, East CRIPTION DEEDS, ETC: rds TING SURVEYS [istoric Site 073 EcoRps:	Private Reside Religious Scientific New Jers	STATE: New	Jersey Jersey 03.1) REC NOV		in- uentl; servio	S STATE COUNTY: ENTRY NUMBER	
SEEINSTRU	Agricultural G Agricultural G Commercial II Educational IM Entertainment IM OWNER OF PROPERTY OWNER'S NAME: <u>American Bapti</u> STREET AND NUMBER: <u>161 Freeway Dr</u> City or town: <u>East Orange</u> LOCATION OF LEGAL DES COURTHOUSE, REGISTRY OF <u>Hall of Reco</u> STREET AND NUMBER: CITY OR TOWN: <u>Flemington</u> <u>REPRESENTATION IN EXIS</u> TITLE OF SURVEY: <u>New Jersey H</u> DATE OF SURVEY: <u>Post Office</u>	iovernment industrial ilitary IX luseum S .st Churches of rive, East CRIPTION DEEDS, ETC: rds TING SURVEYS [istoric Site 073 EcoRps:	Private Reside Religious Scientific New Jers	STATE: New State State State State	Jersey Jersey 03.1) REC MOV		in- uentl; servi 34	S STATE COUNTY: ENTRY NUMBER	

			·	(Check One)				
CONDITION	Excellent	Good	🗌 Fair	Deteriorated	🗌 Ruins	Unexposed		
CONDITION		(Check One)			(Check One)			
	🗌 Alter	ed	😰 Unaltered		Moved	🕱 Original Site		

Exterior: The church is constructed of flat fieldstone, laid up in a random pattern. Larger stones were used at the corners. The rectangular two story building has three bays of windows with louvered shutters on each side. The front gable end has a pair of entrance doors with fanlight and pedimented surround. Reeded pilasters and reeded panels in the door recess frame the six panel double doors. The opposite gable end has a single 20/20 sash window with a fanlight above. The other windows are 12/12 sesh.

Interior: The interior consists of one large rectangular space entered directly from the two exterior doors. Between the doors is a closed up fireplace. Directly opposite is the raised platform with pulpit and altar. Aisles, between the rows of simple source ended pews, lead from each door to the altar. Galleries are on the two sides and rear. These are supported by the side walls and four interior columns. Two open staircases are located on each side of the entry doors. A plaster vaulted ceiling is below the gable roof.

Setting: The Locktown Baptist Church lot, a generous three-quarter acre rustic rural setting with numerous trees, is backed by a small stream. Connected to the church lot is a cemetery, presently maintained by the Locktown Grange, but originally a part of the Baptist Church.



INSTRUCTIO

s S

PERIOD	(Check One or More as Ap	opropriate)		
	Pre-Columbian	16th Century	18th Century	20th Century
	15th Century	17th Century	19th Century	
SPECIFIC	C DATE(S) (If Applicable	and Known)	1819	
AREASO	F SIGNIFICANCE (Check	One or More as Appropriat	te)	
/	Abor iginal	Education	Political	Urban Planning
	Prehistoric	Engineering	Religion/Phi-	Other (Specify)
	Historic	Industry	losophy	
[Agriculture	Invention	Science	
Ę	C Architecture	Landscape	Sculpture	
[Art	Architecture	Social/Human-	
[Commerce	Literature	itarian	
. [Communications	Military	Theater	
[Conservation	Music	Transportation	
TATEME	NT OF SIGNIFICANCE			

The Locktown Baptist Church is a fine example of early Nineteenth Century rural church building. The building, inside and out, has never had any more than minor changes. The floors, pews, pulpit, altar, balconies (galleries), stairways, windows, and doors are all original. The only changes that have occurred in the churches one hundred and fifty year plus history was the installation of electricity and the closing up of the fireplace between the two entrance doorways.

The church exhibits a simple elegence quite typical of rural Hunterdon County. The quiet country setting of the church further enhances its architectural quality.

Religion/Philosophy.

The Locktown Baptist Church was originally a mission church of the Baptistown Congregation, which was organized in 1745. The Locktown Church was organized and built in 1819.

The first minister of the church, Reverend David Beteman, died in 1832 and was buried beneath the church.

9	MALOR	BIBLIOGR.	APHICAL RI	FERENC	ES									
F		<u>H1</u> :	story o Jame rbal in Edna	f Hunt s P. S	erdo nell ion Sec	supp rete	11 11 13	ed by	hia: : .ewere	1881. Towns	ship	Plenni	ing	
10.	GEOGI	RAPHICAL	DATA											
			AND LONGITU				0		INING TH	AND LONG	POINTO	F A PROP		
-	ORNER		ITUDE	1	IGITUD		R		ATITUD		I	LONGITUE	DE	
F			utes Seconds		linutes S	econds			Minutes	Seconds	-	Minutes	Seconds	
	NW	0	, ,	0	,	"		40°	29	05	74	58	16	
	N E S E	0	, ,	0		19		40	-/	• /	1.000		10	
	SW	<u>Q</u> .	1	0	,	29		-						
	APPROX	IMATE ACRI	EAGE OF NON	MINATED P	ROPER	TY:			.75	CUNTY BO	LINBART	1617		S
	STATE:	L STATES A	ND COUNTIE	S FOR PRO	PERTIE	CODE		COUNTY	ATEORY				CODE	ш
	STATE:						-			H	RECE	IVELIX	F	ш
5	STATE:					CODE	- (COUNTY:		(m)	NOV 2	3 1973	CODE	-
	STATE:					CODE	-	COUNTY:		Ci	NATIO		OCODE	S N
	STATE:					CODE	+	COUNTY:			X	O CO	CODE	-
1										<u> </u>	1151	TIL		סג
11.	FORM	PREPARE	D BY								<u> </u>			C
1		ND TITLE:						(())			(III a mar	Von	achnen	0
	H	istori	c Sites	Secti	on	stari		Cher	es Ti	cny &	DAT	E VST.	schner	″ –
ľ			ent of	Enviro	nmer	ital	Pı	rotect	tion		10	-03-1	973	-
5		AND NUMBE		and and V alle de to										0
	B	lox 142	0				-						CODE	Z
[CITY OR						S	MATE	Jer	2 (b 17			34	S
	<u>'1</u>	renton	OFFICER C	FRTIFICA	LION					LREGIST	ERVER	IFICATIO		
12.	STAT	E LIAISON												T
	tional 89-66 in the evalu forth level Name	Historic P 5), I hereby National F ated accord by the Nati of significa National C Richa Commi of Er	ssioner	Act of 1960 is property certify tha iteria and rvice. The nomination	6 (Publ. 7 for ind t it has procedu e recom i is: Local Local En e rtm	ic Law clusion been messe mended	t 1	Nationa Director Date ATTES	Al Regist	Uno f Archeolog 2/15/9	ter	toric Press	s	
	Date	NO	vember 20	, TA13			-	Date						4

PLEASE RET NAME OF PL	ROPERTY Locktown Baptist Church + Cemetery My.
The attack	ned National Register Inventory-Nomination form is being returned to your c clarification of the information indicated below.
1.	Name.
2.	Location.
3.	Classification.
4.	Owner of Property.
5.	Location of Legal Description.
6.	Representation in Existing Surveys.
7.	Description.
8.	Statement of Significance.
9.	Bibliography.
10.	Geographical Data. a. Longitude and Latitude Coordinates. Longitude (or Latitude) appears to be off by about / multe. Please check. b. Acreage.
11.	Form Prepared By.
12.	Certification.
Pho	tographic Coverage
Map	Coverage
Oth	er
	rification or correction of the above items must be made prior to the initiation

of our professional review. Correction of these technical errors does not necessarily insure that the nomination will then satisfy the National Register criteria in full.

Thank you for your attention to the above items checked.

SIGNED: Charlesterrys

PROPERTY Locktown Baptist Church and	STATE n.Q.	e etter i
WORKING NUMBER /1, 23. 73. 3976		Report 4001166
TECH REVIEW PHOTOS 2		
MAPS /		Huntenday Co
CONTROL REVIEW Let margat	<u>-</u>	Um. 11.27.
		0K 73
HISTORIAN		Accept
		12-26-73 C.Shull
ARCHITECTURAL HISTORIAN	-	
ARCHEOLOGIST		
REVIEW UNIT CHIEF Poor form but adequate	z information	. Accept
		12/14/73
BRANCH CHIEF		asent
	r.	1-2-74
KEEPER		h
		zliz
National Register Write-up	Send-back	1.21.74
Federal Register entry 4-2-74	Re-submit	1 - 1924
	Entered	FEB 1 5 1974

NPS Form 10-000-4 (8-05)	RECEIVED 2280 Acrow M. 1024-0018
United States Department of the Interior National Park Service	JAN 2 3 1997
National Register of Historic Places	NAT REGISTER OF HISTORIC PLACES
Continuation Sheet	NATIONAL PARK SERVICE
(ADDENDUM) Locktown Baptis	t Church, Delaware Township,
Section number Page Hunterdon Count	y, New Jersey

THE OLD SCHOOL BAPTIST CHURCH OF LOCKTOWN

by Marfy Goodspeed, 1996

This handsome stone church is located on the Locktown-Sergeantsville Road just south of the Wickecheoke Creek (block 8 lot 1). It was built in 1819 as a second church for the Kingwood Baptist Congregation which had been organized in Baptistown on July 27, 1745. The church in Locktown was called "the Lower Church" to distinguish it from the church in Baptistown. James P. Snell wrote that there were three churches in Locktown, the first built in 1750 of logs, 30 by 38 feet on a lot donated by George Burket. The second church was a frame building, and the third, the one standing today, was built of stuccoed stone. The locations of the two earlier churches are not exactly known, but it has been written that they were near to the existing church. 18th century road records refer to the earlier church as "The Swamp Meeting House."

Reference to the church was found in the minutes kept by the Kingwood Baptist Church. On January 1, 1819, it was agreed "to build a new meetinghouse in the lower part of the Congregation near M. Wm Dilses." On January 24th, they met "at the Schoolhouse near Wm Dilses to consult upon measures best to proceed in building a new meeting house." On April 10th they met again at the Schoolhouse, chose trustees and accepted from Daniel Rittenhouse a deed of conveyance for the meeting house ground and burying ground in the name of the trustees of the Kingwood Baptist Church. The lease was dated May 29, 1819. On October 16, 1819, the Baptists "met at the new meeting house."

Daniel Rittenhouse was owner of the tavern immediately adjacent to the church lot. The "burying ground" could not be located adjacent to the church because of the already existing tavern lot, so it was located on the other side of the tavern lot. The construction of the church was overseen by Daniel Rittenhouse's first cousin, Elisha Rittenhouse. The church building is one of the classic examples of rural architecture of the Federal period in Hunterdon County. The first pastor in the new, stone church, Elder David Bateman, is buried beneath the church floor; the marble communion table records that he died in 1832.

The Baptists of Hunterdon County in the 18th and early 19th century believed in pre-ordained selection, which obviated any need for evangelization or mission work. This became an issue of great moment in 1839, when many of the congregants followed the lead of Elder James Wigg, who advocated a more missionary approach. Wigg was inspired by the "Second Great Awakening" that had swept the country in the 1830's, inspiring evangelical Protestantism, especially among Baptists and Methodists. These were "Antinomiuns," who claimed to have been visited by God with "New Light," during intense experience of adult conversion, or being "born again." United States Department of the Interior National Park Service

National Register of Historic Places Continuation Sheet

	(ADDE	NDUM)	Locktown Baptist Church, Delaware Towns	ship,
Section number	8	Page 2	Hunterdon County, New Jersey	
Section number		raye	· · · · · · · · · · · · · · · · · · ·	

The dispute reached a crisis when the adherents of the Old School philosophy locked Wigg and his followers out of the church. Apparently the 'new schoolers' added a second lock of their own. This was of great interest to Benjamin Hyde, the tavernkeeper next door. He had a sign made up for his tavern featuring the two locks plus a third, added for aesthetic reasons. The tavern sign is thought to have given the hamlet its name. Unfortunately, the sign and the locks have disappeared.

As to the Baptists, the schism could not be healed, and the new schoolers went their own way. Their congregation has survived in Baptistown, while the Old Schoolers, refusing to reach out for new members, dwindled; in 1880 Snell wrote that there were only 71 congregants and the property was valued at \$5,000. By 1960, they had all gone and Howard Johnson, the remaining trustee, "locked the door with sadness forever" in 1967.

The property was taken over by the New Jersey Baptist Convention of East Orange, New Jersey, and occasional meetings were held there. In the early 1970's, township residents made repairs to the building, removed the stucco and put the church on the National Register of Historic Places. In 1985, the Baptist Convention decided to put the church up for sale. It was purchased by Robert Hughes of Flemington, who intended to convert the building to a residence. But a group of concerned residents organized themselves as "The Friends of the Locktown Stone Church," and enlisted the support of Donald Jones, who purchased the church from Mr. Hughes in 1988. With the help of a Green Acres loan, the Township purchased the church from Mr. Jones and then leased it to the Friends for twenty years with the understanding that the Friends would restore it for public use.

SOURCES OF INFORMATION:

Minutes of the Kingwood Baptist Church, Vol.I, 1742-1824.

- James P. Snell, *History of Hunterdon and Somerset Counties*, Philadelphia, 1881, page 378.
- J.M. Hoppock, "Old School Baptist Church at Locktown," Democrat-Advertiser, January 4, 1906.
- Clinton B.Wilson, "The Old Locktown Baptist Church," Lambertville Beacon, c. 1970.

William Rittenhouse, unpublished recollections, 1988.

ADDENDUM - - Section 8, Page 3

LOCKTOWN STONE CHURCH

HISTORIC STRUCTURES REPORT

April 1989

Prepared for: Friends of the Locktown Stone Church, Inc. RD 3, Box 796 Stockton, New Jersey

Prepared by: Bertland Associates Box 11 Port Murray, New Jersey

ADDENDUM - - Section 8, Page 4

ARCHITECTURAL DEVELOPMENT

Although the development history of Locktown Stone Church can be generally understood through analysis of its physical fabric, the 19th-century church minutes provide a wealth of information about repairs and modifications made to the building and its site throughout the period and, in some cases, about details and features that have not survived. Much of the work ordered by the trustees of the church appears to have been periodic repairs necessitated by deteriorated conditions; alterations also were made in reponse to changing technologies and in an attempt to improve the security and appearance of the property and the comfort and convenience of its users. While questions such as the character of the original altar and the date of its replacement remain unanswered, a fairly clear picture of the church's architectural history has emerged from careful examination of the building, coupled with study of the church minutes and other historical sources.

Built in 1819, Locktown Stone Church is picturesquely sited in a stone-walled yard shaded by several large old trees at the northern edge of the village to which it gave name. Although its location was dictated by the distribution of the Kingwood Baptist congregation and by the gift of a half-acre building lot, the placement of the church to face south instead of the road reflects the traditional southern orientation preference that prevailed throughout the rural region for both public and private buildings into the middle decades of the 19th century.

In most aspects of its construction and detailing the church is a product of vernacular building traditions. It is of traditional load-bearing masonry construction, utilizing locally availible materials, and incorporates a post-and-beam truss system in the open interior to support the roof and balcony. Its rubble-stone walls are bedded with a clay mortar and originally were stuccoed to prevent moisture intrusion, as was commonly the practice in the Traditional mortice-and-tenon joinery was used to construct area. the well-built frames of the roof and the balcony's floor and seating platform; the first floor is more crudely framed with buttjoined top-hewn log joists. Interior and exterior features such as the simple window surrounds, random-width flooring, white-washed plaster walls, and beaded chair rail and baseboard are finishes typical of the average early 19th-century farmhouse. The unpainted gallery seats differ little from a simple bench or settle, and the pews below are embellished with little more than paint and quirk bead-edged panels on the aisle ends.

For other aspects of the building's design, one must look to classical architectural sources which reached America from England in the 18th century and which were subsequently transmitted by example and pattern book from sophisticated urban centers to the hinterlands. For its basic form, as well as certain decorative details, the builders of Locktown Stone Church clearly were influenced by classical architectural sources.

ADDENDUM - - Section 8, Page 5

Locktown Stone Church exemplies the church type which appeared in the region in the late 18th century and remained popular until the middle of the 19th century. The type is characterizeed by a symmetrical rectangular form, gable-end principal facade with one or two entries, and a regular fenestration pattern. While a belfry occasionally crowns the front gable, the steepleless version (of which Locktown is an example) is more common. The roots of the type undoubtedly lie in the classically inspired designs of English architects Christopher Wren and James Gibbs which began influencing the church architecture of English America before the middle of the 18th century. From the evidence of the very few surviving examples and documentary sources, the region's earliest churches were of a meetinghouse type, essentially domestic in scale, with the entry not in the gable end, but in one of the long walls. A transitional phase between the two types is suggested by one 18th-century area church with both gable-end and side-wall entries, but by the early 1800s gable-fronted churches were proliferating throughout the In the later 19th century, however, the gable-fronted type region. disappeared from the local building vocabulary, supplanted by churches of a variety of Victorian revival-style designs.

While some examples of the gable-fronted church type are quite unadorned, most are embellished, with varying degrees of sophistication, with detailing derived from one or more of the classically based architectural styles popular during the first half of the 19th century. At Locktown Stone Church the most notable exterior feature is the paired front entries whose pedimented form has 18thcentury Georgian antecedents, but whose detailing, incorporating reeded panels and moldings and diamond-shaped lozenges, is characteristic of the more delicate Federal style popular in the early 1800s. Reeded paneling appears again on the enclosed railing of the U-shaped balcony. While the exuberantly detailed entries may be said to typify the freedom with which local craftsman interpreted classical motifs; the proportions and detailing of the balcony's columns probably reflect a lack of understanding and skill. Although the design of the balcony columns clearly is based on the Tuscan column, the classical principal of entassis (the intentional slight convex curving of the vertical profile of a tapered column to overcome the optical illusion of concavity that characterizes sraight-sided columns) was not understood by their maker who also greatly modified the proportions and details of the Tuscan order's capital and base.

The original altar was no doubt an architectural, as well as the religious focal point of the church. Nothing is known about its design other than the outline left in the plaster of the north wall and what may have been one of its staircase stringers, recyled in constructing the present altar, on which a paint ghost suggests a heavily lobed applied ornament. Physical and stylistic evidence date the present altar to the late 19th or possibly early 20th century; howewer, the treatment of its central lectern and flanking pedestals reveals classical influences. Unfortunately, the church minutes make no reference to its installation.

ADDENDUM - - Section 8, Page 6

Other than an 1830 order for hinges (Church minutes, Vol. II 8/28/30 entry), the earliest record of repairs to the fabric of the church comes from two 1848 entries in the church minutes noting agreement to repair the outside of the building (7/29/48) and to open a subscription to provide the necessary funds (10/28/48). In the 1860s and early 1870s, repairs evidently were made to the windows and doors, including the repair of the north window and the rehinging of broken shutters (11/30/61, 8/25/66, 2/24/72, and 8/31/72). A major program of repair occurred in the mid-1870s. In 1873, the trustees appointed a committee to arrange the work and raise money, giving first priority to a new roof (2/22/73). The work apparently was done within one year, since the accounts were settled and the bills paid early in 1874 (2/28/74 and 5/30/74).

That the new roof was tin is suggested by a February 1874 directive to have the roof painted, and in fact, in late 1886, it was "thought necessary to have the tin roof painted," the bill for which was presented in August of the following year (11/27/86 and 8/27/87). The present roof may be this roof; otherwise, the roof installed in the 1870s would have had to have been removed and replaced by the wood shingles which underlie the present metal cladding. The roof, no doubt, was originally covered with wood shingles.

Over the course of the 19th century the building's heating and lighting were periodically upgraded. In 1830, a member of the congregation was appointed "to get and install some lights," presumably oil lamps of some type (7/28/30). Lamps were again ordered in 1870 and paid for in the following year (11/23/70 and 2/25/71); they probably were kerosene lamps, in general use by that time. How long the congregation made use of the fireplace, which could never have provided sufficient heat to warm the building, is unknown. A stove may have been installed as early as 1820, when building superintendent Elisha Rittenhouse reported that one could be obtained for the meetinghouse (1/1/20). Wood stoves evidently were in use well before 1850; at the October meeting of that year, it was agreed to order a cord of wood for the stone meetinghouse and the committee investigating the purchase of coal stoves reported that they had not done so since they had not yet sold the old stoves (10/26/50). Thereafter, the minutes make repeated reference to the repair and purchase of stoves and stove pipes. In 1873, it was agreed to move the coal stoves

> from their present positions in the center of the house and put them on the outside of the isles (sic) taking out a sufficient number of seats for that purpose (11/29/73).

This was not done until 1875, when two new stoves were purchased to replace the worn-out old stoves (2/27/75). The stoves evidently were again replaced in 1894 (12/22/94). The present coal stove dates to the 20th century.

ADDENDUM - - Section 8, Page 7

As noted above, pews were moved in 1875 to allow for the repositioning of the stoves. In 1871, alterations to the pews were made "to make it more convenient getting in and out on funeral occasions" (2/25/71). The trustees agreed to buy 70 feet of new carpeting for the aisles and front of the altar in 1884, and the following year agreed to carpet the floor between the seats and around the stoves (5/9/84 and 8/29/85). What this carpet or its predecessor looked like is unknown; however, the ingrain carpet fragment on the altar footstool may be from the 19th-century carpeting used in the church. The present aisle carpeting is a 20thcentury replacement.

In addition to the tin roof, both the exterior trim and interior finishes apparently were painted in the later 19th century. The female members of the congregation were asked in 1872 to undertake raising money to have the church "painted inside and whitewashed" (2/24/72). It is not known whether or not the "sisters" were successful in this endeavor. In 1887, it was agreed to paint all of the exterior trim, and two years later a bill was presented for the materials and labor for the work (8/27/87 and 5/18/89). Among the materials purchased were 50 pounds of white zinc, 2 pounds of umber, and 12 pounds of green paint; the trim probably was painted white and the shutters green.

In the 20th-century relatively little was done to the church other than minor repairs. Major exceptions are the shortening and rebuilding of the north window and the removal of stucco from the exterior walls and their repointing with portland cement, work done in the 1970s.

Repairs and improvements were also made to the church grounds over the course of the 19th century. In 1860, the trustees agreed to rebuild the wall on the south and west sides of the church (8/25/60); it presumably had been constructed some years earlier and may well be the present wall. A lock was ordered for the yard gates in 1874 (8/29/74). The wall was repaired again in 1881, and in 1893 it was decided "to have the yard fence re-roofed where it needs it" and to repair or replace the gate (11/26/81 and 9/30/93)." The re-roofing presumably referred to a raked wooden capping, like that at Mount Pleasant Cemetery in nearby Alexandria Township. A double-leaf picket gate hung on strap hinges is visible at the front entrance to the churchyard in a 1960s photograph of the church. The present concrete capping is a 20th-century alteration. Hitching posts and rails were installed or repaired in 1857, 1880, 1887, and in 1894 when it was resolved to get "new posts and iron rods" to replace the old decayed "tying places on the east side of the yard" (3/7/57, 2/28/80, 8/27/87, and 5/19/94). "A couple of backhouses," presumably privies, were ordered built in 1869 (5/15/69).

The most prominent improvement of the church property was the construction of the wagon sheds which evidently stood to the north of the church along the west property line. While it was first


ADDENDUM - - Section 8, Page 8

resolved that members of the congregation could build wagon sheds at their own expense in 1851 (1/25/51), little if any construction appears to have occurred until 1869-70. It was again resolved in 1865 that members could build sheds; in 1869, rules were adopted regulating the construction of sheds and a committee appointed to specify their materials and location (2/25/65 and 2/27/69). Two rows of sheds were built, and in 1870, the space between the rows was ordered boarded-up (11/23/70). The sheds were repaired in 1876 and whitewashed in 1877 (11/25/76 and 8/25/77). After the west row of sheds blew down in 1893, a committee was appointed to arrange for their reconstruction (9/30/93). Problems with unauthorized use of the sheds by non-church members, led to a directive ordering the sexton to have the sheds cleared and a gate installed to close the yard (5/19/94). The shed-rebuilding committee reported the completion of its work in 1894, noting that fourteen stalls had been constructed and sold. A photograph taken in the 1960s of the back of the church includes a corner of the what appears to the end of the row of wagon sheds along the west side of the rear yard. The structure depicted had a shed roof and vertical board siding.

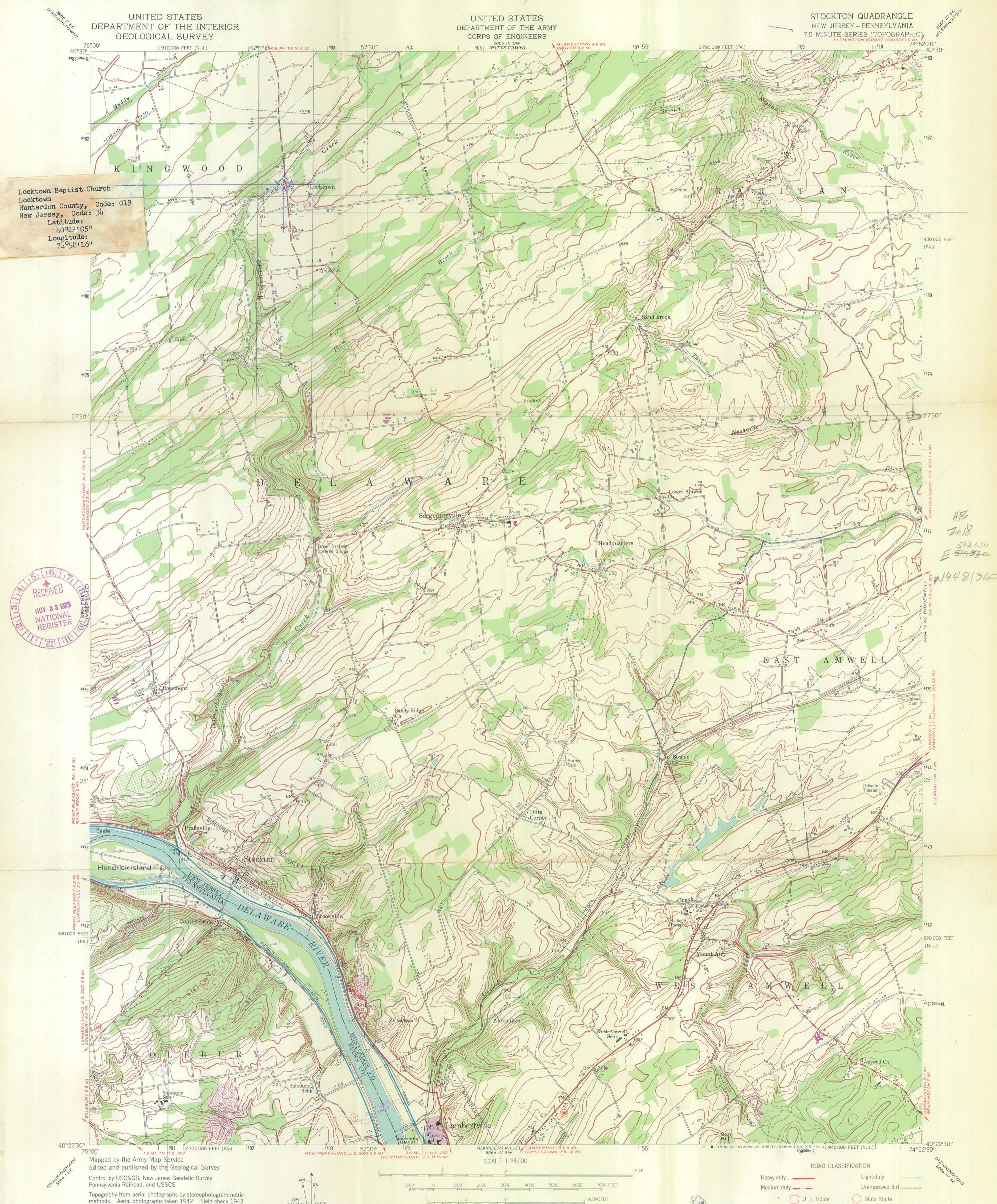
UNITED STATES DEPARTMENT OF THE INTERIOR NATIONAL PARK SERVICE
NATIONAL REGISTER OF HISTORIC PLACES EVALUATION/RETURN SHEET
REQUESTED ACTION: ADDITIONAL DOCUMENTATION
PROPERTY Locktown Baptist Church NAME:
MULTIPLE NAME:
STATE & COUNTY: NEW JERSEY, Hunterdon
DATE RECEIVED: 1/23/97 DATE OF PENDING LIST: DATE OF 16TH DAY: DATE OF 45TH DAY: 3/09/97 DATE OF WEEKLY LIST:
REFERENCE NUMBER: 74001166
NOMINATOR: STATE
REASONS FOR REVIEW:
APPEAL:NDATA PROBLEM:NLANDSCAPE:NLESS THAN 50 YEARS:NOTHER:NPDIL:NPERIOD:NPROGRAM UNAPPROVED:NREQUEST:NSAMPLE:NSLR DRAFT:NNATIONAL:N
COMMENT WAIVER: N
$\sqrt{\text{accept}}$ RETURNREJECTZ (2.97) date
ABSTRACT/SUMMARY COMMENTS:
Additional Documentation Accepted

RECOM. / CRITERIA	discipline fistorian
TELEPHONE	DATE

DOCUMENTATION see attached comments $\rm Y/N$ see attached SLR $\rm Y/N$







methods. Aerial photographs taken 1942. Field check 1943 Culture revised by the Geological Survey 1954

Polyconic projection. 1927 North American datum 10,000-foot grids based on New Jersey coordinate system and Pennsylvania coordinate system, south zone 1000-meter Universal Transverse Mercator grid ticks, zone 18, shown in blue

Revisions shown in purple compiled by the Geological Survey from aerial photographs taken 1970. This information

UTM GRID AND 1970 MAGNETIC NORTH DECLINATION AT CENTER OF SHEET

10½° 187 MILS 0°02' 1 MIL

THIS MAP COMPLIES WITH NATIONAL MAP ACCURACY STANDARDS FOR SALE BY U.S. GEOLOGICAL SURVEY, WASHINGTON, D.C. 20242 A FOLDER DESCRIBING TOPOGRAPHIC MAPS AND SYMBOLS IS AVAILABLE ON REQUEST

CONTOUR INTERVAL 20 FEET DATUM IS MEAN SEA LEVEL

1 KILOMETER

NEW JERSEY

QUADRANGLE LOCATION

STOCKTON, N. J. - PA. N4022.5-W7452.5/7.5

1954 PHOTOREVISED 1970 AMS 6064 IV NW-SERIES V822

Purple tint indicates extension of urban areas

not field checked



State of New Jersey

DEPARTMENT OF ENVIRONMENTAL PROTECTION

TRENTON 08625

OFFICE OF THE COMMISSIONER

November 20, 1973

Dr. William Murtagh Keeper of the National Register Department of the Interior National Park Service 18th & C Streets, N.W. Washington, D.C. 20240

Dear Dr. Murtagh:

I am pleased to nominate the following places to the National Register of Historic Places:

Locktown Baptist Church and Cemetery, Locktown, Hunterdon County

/Lyons Farm Schoolhouse, Newark, Essex County

/All Saint's Memorial Church, Navesink, Monmouth County

John Jacob Faesch Manor House, Mount Hope, Morris County

✓ Stephen Condit House, Parsippany-Troy Hills Township, Morris County

These nominations have received approval of the State Review Committee for Historic Sites.

Should you want any further information concerning these applications, please feel free to contact the staff of the Historic Sites Section, Box 1420, Department of Environmental Protection, Trenton, New Jersey, 08625, telephone (609)-292-2023.

Sincerely yours,

Jullion

Richard J. Sullivan Commissioner



OFFICE 1

.

ENTRIES IN THE NATIONAL REGISTER

	STATE	NEW J	E	20	EY	
Date	Entered	FEB	1	53	1974	

Name

Location

All Saints' Memorial Church in the Highlands of Navesink Complex

Condit, Stephen, House

Locktown Baptist Church

Navesink Monmouth County

Parsippany-Troy Hills Township Morris County

Locktown (Delaware Twp.) Hunterdon County

State Historic Preservation Officer

Dept. of Environmental Protection

Post Office Box 1420

Trenton, New Jersey 08625

Mr. Richard J. Sullivan, Commissioner

Also Notified

Hon. Clifford P. Case Hon. Harrison Williams, Jr. Hon. James J. Howard Hon. Peter H.B. Fredinginyson Hon. Joseph J. Maraziti

Director, North Atlantic Region

MMott/row


PR

2/19/74



State of New Jersey

Department of Environmental Protection NATURAL AND HISTORIC RESOURCES CN-404 TRENTON, N.J. 08625-0404 TEL: (609) 292-3541 FAX: (609) 984-0836



January 16, 1997

Ms. Carol Shull Chief of Registration National Register of Historic Places National Park Service Department of the Interior Washington, D.C. 20240

Dear Ms. Shull:

I am pleased to submit additional information concerning the Locktown Baptist Church, Delaware Township, Hunterdon County, New Jersey to the National Register. The church was previously entered in the National Register on February 15, 1974.

This application has received majority approval from the New Jersey State Review Board for Historic Sites. All procedures were followed in accordance with regulations published in the Federal Register.

Should you want any further information concerning this application, please feel free to contact Ms. Dorothy P. Guzzo, Administrator of the New Jersey Historic Preservation Office, CN 404, Trenton, New Jersey 08625 or call her at (609) 292-2023.

Sincerely,

James F. Hall Deputy State Historic Preservation Officer

Christine Todd Whitman Governor

> New Jersey is an Equal Opportunity Employer Recycled Paper